
# PN. ABL-78178321

## AN AFRICA STRATEGY FOR IIMI

C.L. Abernethy D. Berthery



**INTERNATIONAL IRRIGATION MANAGEMENT INSTITUTE** 

# AN AFRICA STRATEGY FOR IIMI

C.L. Abernethy D. Berthery

JULY 1986 INTERNATIONAL IRRIGATION MANAGEMENT INSTITUTE SRI LANKA

#### Summary

This document was prepared for presentation initially to IIMI's Program Committee, which met in January 1986, and is the first step towards organizing a coherent program by which IIMI will relate to those African countries which practice irrigation.

Section 2 contains a rapid overview of the present state of irrigation in Africa. There is at present about 9 M ha of irrigated land in Africa. Much of this is concentrated in a very few countries: Egypt has 27% of the total, Sudan 19%, Madagascar 11%, Nigeria 9%, and Morocco 6 percent. The remaining 27% is dispersed among 37 countries; and a substantial number of these are highly relevant to IIMI's purposes, since their need for more foodproduction capacity is high, and their recent history of irrigation development has revealed management and planning difficulties. Section 2 also tries to identify certain distinctive elements of the African situation, which may lead to some research needs that differ from Asia's. Africa's generally low population density is emphasized, and its effects upon labor supply, market demand, and the frequently low utilization of rainfed agricultural potential. Also the prevalence in Africa of systems smaller in scale than those in Asia is noted, and with it the potential for self-managed systems.

In Section 3 is given a short selection of nine contemporary irrigation management problems. The list is neither exhaustive nor in any order of priority, but is chosen for relevance to several African countries, for relevance to IIMI's purposes and already established programs, and for inherent interest. This section is intended to impart a general idea of the challenges that will confront IIMI if it initiates an Africa program.

Section 4 proposes major features of such a program. It is based upon these premises (a) that resident scientist posts will be the principal mode of IIMI representation; (b) that IIMI should deploy its staff with the aim of establishing a relationship, either at residential or visiting level, with all countries which have irrigation; (c) that the main vehicle for identifying and analyzing local irrigation management problems will be collaborative research with local institutions.

The proposed program envisages that initially resident scientists will be deployed at 9 centers (Antananarivo, Wad Medani, Cairo, Rabat, St. Louis, Ouagadougou, Kano, Nairobi and Harare), and that all but the first three in this set will have multi-country assignments (Table 4) but with primary emphasis upon the host country. In a further phase of consolidation of the program it is proposed that regional offices of IIMI would be established later, one for West Africa and one for East and Southern Africa. These will oversee and co-ordinate the work of the resident scientists.

It is envisaged that professional development and information exchange will fill a greater proportion of the resident scientists' time than in Asia. These items are discussed in sections 4.7 - 4.8. The idea of a training center for all Africa is considered but deferred for re-examination as the program consolidates.

Program management, and liaison with Digana for co-ordination into IIMI's total program, are considered in Section 4.9.

The launching of such a program requires a great deal of early administrative effort, and negotiations with many governments, both recipients and donors, as well as finding individuals with the talents required for resident scientist posts, so its timing is not predictable. In section 4.10 and Table 7 some effort is made to indicate the possible outline of a time schedule.

Initial proposals for appropriate research subjects at each of the nine centers are indicated in section 4.4, 4.6 and Table 5.

#### ACKNOWLEDGEMENTS

This document was written by Charles L. Abernethy (Consultant, United Kingdom) and Daniel Berthery (IIMI staff).

It draws substantially upon the findings of IIMI's exploratory missions to Africa and the collective African experience of the mission members who included, as well as the authors, Dr. Ralph W. Cummings (formerly Director-General ICRISAT), Geert Diemer (University of Wageningen, Netherlands), Dr. David Groenfeldt (IIMI staff), Robert Hlavek (CEMAGREF, France), Gilbert Manuellan (Ministry of Agriculture, France), Jean Verdier (CEMAGREF, France), Dr. Alfred S. Waldstein (Consultant, United States), Dr. Bret Wallach (Ford Foundation, Khartoum) and Dr. Thomas Wickham (Director General, IIMI).

These missions were greatly assisted by conversations with many members of national irrigation departments, universities and other institutions interested in irrigation, as well as by the Resident Representatives and local staffs of World Bank and Ford Foundation Offices, who were most valuable in arranging interviews and coordinating mission programs. The Ford Foundation also met most of the costs of one of these missions, for which IIMI records its graticude.

#### Contents

#### 1. INTRODUCTION

- 1.1 IIMI's objectives and history
- 1.2 General background to the preparation of an African strategy

#### 2. AFRICAN IRRIGATION: A SUMMARY

- 2.1 Distribution of irrigation
- 2.2 Types and scales of irrigation
- 2.3 Population
- 2.4 The physical environment: geology, soils, hydrology
- 2.5 Crops
- 2.6 Professional manpower
- 2.7 Organizations

#### 3. CURPENT MANAGEMENT PROBLEMS

- 3.1 Self-management of irrigation systems
- 3.2 Labor constraints and farmer behavior
- 3.3 Stimulation of the very small scale
- 3.4 Water-saving technologies
- 3.5 Equity
- 3.6 The planning dimension and the early phases of introducing irrigation
- 3.7 Settlement
- 3.8 Conjunctive operation of irrigation and rainfed agriculture
- 3.9 Financing of operation costs

#### 4. AN IIMI PROGRAM

- 4.1 Functions
- 4.2 Staff deployment: general considerations
- 4.3 Characteristics of an IIMI center of operations
- 4.4 Proposed locations of centers of operations
- 4.5 Modes of research
- 4.6 Initial research topics
- 4.7 Professional development
- 4.8 Information
- 4.9 Program management
- 4.10 Phasing of program

#### 5. DIRECTOR GENERAL'S RECOMMENDATIONS

- 5.1 Background
- 5.2 Program
- 5.3 Locations, scope and phasing
- 5.4 Staff
- 5.5 Financial Support
- ANNEX 1 Illustrative Cost Estimates for Two Models of IIMI Activity in Africa
- ANNEX 2 Partial List of Relevant Institutions and Agencies

#### TABLES

- 1 Irrigated areas and populations in 48 African countries
- 2 Food production potential of African countries, without irrigation
- 3 Anticipated deficits/excesses in population-supporting capacity of African countries
- 4 Proposed location of IIMI centers in Africa
- 5 Suggested topics of study at the nine proposed centers of operation
- 6 Staff structure
- 7 Proposed phasing of the early stages of the program

#### MAPS

- 1 The countries of Africa
- 2 Proposed centers and regional groupings for IIMI operations

1

#### 1 INTRODUCTION

#### 1.1 IIMI's objectives and history

- 1.1.1 The International Irrigation Management Institute was formally established with headquarters at Digana, Sri Lanka, early in 1984. Its initial efforts have been devoted to establishing programs that relate to the irrigation systems of south and south-east Asia.
- 1.1.2 The central purpose of IIMI is to enhance national capability in managing irrigation systems. It aims to do this through three functions: research on common issues, training and professional development, and information exchange. Since research, even on generalized topics, has to be grounded in empirical field experiences and field data, IIMI seeks to deploy its professional staff mainly in the field, in the various countries where irrigation is significant. The headquarters in Sri Lanka will, it is planned, remain a relatively small core, for program direction and administrative support.
- 1.1.3 Within the total field of irrigation management, IIMI has identified three major themes upon which it aims to exert its principal research efforts. These are:
  - a. System management

b. Rehabilitation and design for management (that is design principles that facilitate good management)

c. Community-managed irrigation.

IIMI retains a further category for "other" research, to accommodate occasional interesting or significant topics that do not match these main themes.

- 1.1.4 IIMI tries to investigate aspects of these three themes, mainly through collaborative studies arranged with irrigation authorities (or other institutions such as universities) in the relevant countries.
- 1.1.5 Programs of study under resident IIMI scientists have been established in Indonesia, the Philippines, Sri Lanka and Nepal; and in December 1985 agreement was reached on the establishment of an IIMI branch in Pakistan.

#### **1.2** Background to the preparation of an African strategy

- 1.2.1 As its south Asian operations begin to consolidate, IIMI wants to consider expansion of its range of knowledge and of services on a broader international basis, and its Board directed in June 1985 that a paper be compiled, suggesting a strategy for IIMI operations in Africa. The present document is the result.
- 1.2.2 In preparation for this, IIMI has sent three exploratory missions to different African countries during the latter part of 1985, in order to learn the views of people involved in African irrigation, as to what kind of programs they thought ILMI should offer, what management problems they faced, and what level of interest they felt in IIMI. These missions went to Senegal, Mali, Burkina Faso, Niger and Sudan in June 1985; to Morocco in May 1985; and to Madagascar, Zimbabwe, Zambia and Sudan in November-December 1985. The findings and recommendations of these preliminary missions have been given in separate reports; these findings are not recapitulated here, but they contribute the main sources of ideas for the present paper. In addition, individual members of the exploratory teams have contributed their extensive personal knowledge of other irrigation systems of the continent, so that this document draws upon direct experience or contacts with well over half of the African countries that practice irrigation, including all of the major ones, except South Africa.
- 1.2.3 The nine countries visited in this preparatory process were chosen so as to be adequately representative of the scales and methods of irrigation found in Africa and the climatic, human and economic environments within which it has to function. It was not thought practical, at this stage when IIMI is not yet certain what resources will be available to it for African operations, to visit more widely. As a result, this document contains some proposals for future operations in countries with which IIMI has not yet made formal contacts.

#### 2 AFRICAN IRRIGATION: A SUMMARY

#### 2.1 Distribution of irrigation

- '.1 Table 1 gives certain basic statistics about areas and populations in 48 African countries. The only African countries not included in that table are Seychelles (which is not always considered part of Africa), Djibouti (about which we do not have data, but it is very small) and South Africa (which is not expected to participate in IIMI's programs). Map 1 shows the country boundaries.
- 2.1.2 The countries of Table 1 are arranged in order of their total irrigated areas in 1982. Statistics of irrigated areas are always somewhat doubtful, and may mean different things. Here, we are using the data given in the FAO studies of Land, Population and Food, which (we understand) includes all land equipped for artificial application of water. Thus, Table 1 includes so-called "informal" irrigated land, as well as the larger "formal" systems built usually by the state or by companies. There are therefore some very substantial differences between the irrigated areas listed in Table 1 and those in other source-books (e.g. FAO Production Yearbook) where, in at least some countries, data seem to refer to formal systems only.
- 2.1.3 Table 1 helps us to make some basic sub-divisions among the rather large number of countries involved. There are 9.0 M ha of irrigated land in Africa. It is distributed very unevenly. Of the total, nearly 60% is accounted for by the "big three" countries, Egypt, Sudan and Madagascar. Each of these has an old-established tradition of irrigation, on to which modern systems have continued to be added in recent decades.
- 2.1.4 Nigeria comes next, with 840,000 ha. This statistic is perhaps among the most doubtful in the list. Nigeria's irrigation has grown fast in the past 20 years; but most of that growth has been in the "informal" or non-state sector, where units of development are small and hard to count or quantify. However, it does seem that Nigeria is rapidly joining the major group.
- 2.1.5 Then there are 16 countries which at present irrigate 50,000 to 500,000 ha. These countries are irrigators at a sufficiently substantial level to justify moderately strong irrigation departments in government, and a general awareness of at least some irrigation technologies among their farming population. These countries are Morocco, Algeria, Libya, Senegal, Guinea, Tunisia,

Mali, Zimbabwe, Tanzania, Ethiopia, Sierra Leone, Somalia, Mozambique, Ghana, Ivory Coast, and Swaziland. There is a predominance of Mediterranean and West African countries. In regard to the figure of 500,000 ha for Morocco, we should again note that there is some doubt. The Moroccan system also is growing fast, and other data gives an area of irrigation as high as 730,000 ha for this country.

- 2.1.6 And then there is the largest set: 20 countries in which there is 10,000-50,000 ha of irrigated land. Typically such countries have only one or two state projects, sometimes also some commercially run estates for a special crop like sugar, and perhaps a little customary or village irrigation near rivers. The list of countries is quite long: they are numbers 21-40 of Table 1.
- 2.1.7 Last there are 8 countries (numbers 40-48) with negligible areas of irrigation in 1982. These are either very small countries, or lie in the high rainfall area of the central African rain forests.

#### 2.2 Types and scales of irrigation

- 2.2.1 The methods of irrigation used in Africa are so diverse that rather little can usefully be accomplished by making generalized classifications. However, some limited generalizations may be of help, especially to readers more familiar with Asia or other continents.
- 2.2.2 The Nile system is the only one that bears any close resemblance to the major river irrigation systems of south Asia. It has major dams, and capacity for almost total regulation of downstream flows; it has a sequence of great barrages and some of the world's largest canal systems, distributing to land units in the order of 50,000 to 800,000 ha from a single outlet. It has therefore, major control and distribution problems at the very large scale where large irrigation bureaucracies must be a feature.
- 2.2.3 Elsewhere systems are generally much more modest. This has a variety of reasons: large rivers, and extensive alluvial plains, are by no means as common as in South Asia; governments are often small and lack the organizational resources for such systems; but most of all the population density, and therefore the food needs, of Africa have not hitherto justified irrigation on the immense scales encountered in South and East Asia.
- 2.2.4 So village-scale systems of irrigation may be considered more "standard" in many parts of Africa. In Madagascar this accounts for 70% of all irrigation, and it is also present in Nigeria,

Senegal and many other countries in the middle rank of irrigators. Often these systems are traditional and get little or no help or stimulus from Governments. In spite of (or, some say, because of) this lack of government action, they have often flourished; most notably, it seems, in Nigeria. But firm facts on this sector are often in short supply, or inaccurate.

2.2.5 Modern, medium or high-technology irrigation (meaning especially mechanized and micro-irrigation) has not yet made much impact in Africa. The Mediterranean countries, with an acute water shortage and also a high-price market in Europe for export crops, have invested in sprinklers and automatic control systems; Zimbabwe, with its very recent colonial history, and a substantial number of farmers of European origin with good resources of finance and technical knowledge, has its own irrigation equipment industry; but elsewhere flood irrigation in basins or furrows is normal.

#### 2.3 <u>Population</u>

- 2.3.1 A salient feature of Africa, which has important determining influences on its irrigation development, is its low population density. As with any other general statements about a continent, this not true everywhere: in the lower Nile valley and some other areas like western Kenya people are very closely packed. But all Africa has only two-thirds of India's population, although it is ten times as large. Overall, the numbers amount to 0.16 persons/ha (16 persons/km2). Only in the island states and the mountainlocked enclaves (Rwanda, Burundi) does it exceed 1 person/ha.
- 2.3.2 For irrigation, this low population density has three significant consequences:

a. Labor is often scarce, and often labor, rather than land or water, is the limiting resource that most influences farmers' behavior and choices.

b. Markets for surplus agricultural production cannot be assumed to exist: distances to market are often great, and transport systems bad, so farmers are not necessarily market-oriented.

c. Not all potential rainfed agricultural land has yet been utilized.

2.3.3 All these constraints are significant, but let us look particularly at the last one. It is a little difficult to quantify. The most serious attempt at this, on a continental basis, has been the FAO study of Land, Population and Food, in which each country (and in each continent, not Africa alone) was divided into many agroecological zones, whose food-producing potential was assessed on the basis of soil, terrain and climate parameters. On this basis it appears (Table 2) that several of the favorably situated African countries are so far using, for rain-fed agriculture, only 5% or less of the potentially usable land. Over the whole continent, the proportion of potential land that is actually in use is only 17 percent.

- 2.3.4 So African governments wishing to increase their staple food production have (generally) a three-way choice: to increase the area under rain-fed production; to increase (by higher inpucs or by market stimulus) the output of existing rainfed land; or to introduce irrigation.
- 2.3.5 Moreover, these choices may (to some unequal extent) also be available to the individual farmer. He may (eg. in Zimbabwe) operate some kind of dual system in which he has irrigated and rain-fed land. He will apportion his efforts between these two according to his own estimate of the rewards they bring. He, or his family group, may, after irrigation settlement, retain access to rain-fed land, to which, he can return if he finds that he dislikes the different life of an irrigator.
- 2.3.6 We emphasize these aspects of the rain-fed alternative to irrigation, because it seems crucial to understanding many happenings in African irrigation. There have been numerous reports in recent years of African irrigation systems failing: farmers deserting them, or showing insufficient motivation. If there were no alternative to irrigation as the means of feeding the family, it is hard to believe these things would occur.
- 2.3.7 On the other hand, the availability in many countries of a rain-fed alternative means that, economically, irrigation must compete with this. Many modern schemes seem far too costly to meet this obvious criterion.
- 2.3.8 Like many other human endeavors, irrigation is likely to meet with greatest success in conditions where it is most truly necessary. Table 3 is an attempt to identify "need", in the limited terms of food production and self-sufficiency. Here we compare the estimates derived from FAC's LPF studies (para. 2.3.3), of the population which could be supported under rain-fed agriculture alone, with the expected actual populations. Rain-fed agriculture can of course improve as inputs improve, and so in Table 3 we choose to look (rather arbitrarily) at conditions in the year 2000 under "low" or traditional agricultural inputs, and 25 years later under enhanced on "medium" inputs.

- 2.3.9 Of course such an index of "need" is rough and inexact, but it gives us certain indications of where the continent's food problems are likely to be most acute within the time-scales of planning processes. It seems reasonable to think that people and institutions in these countries will be particularly receptive to the kind of ideas in irrigation management, for which IIMI exists.
- 2.3.10 Looking at the upper half of Table 3, we see that major countries with large problems, either present or threatening, include especially Egypt, Kenya, Nigeria, Ethiopia, Algeria, Morocco; countries that must expect rather smaller deficiencies (but no less acute, since their size is generally smaller) include Rwanda, Niger, Uganda, Libya and Tunisia.
- 2.3.11 But this exercise tells us something else about African irrigation. Two of the major practitioners, Sudan and Madagascar, do not, by these standards, "need" irrigation at all. In Sudan, the major irrigation schemes are not designed primarily for food, but for cotton and sugar, irrigated cereals having been included initially for the needs of the cotton cultivators. In Madagascar, on the other hand, although average population density is low, in the highlands it is comparatively large and food supply problems exist. In addition, the dietary tradition of rice was established long ago by immigrants from Indonesia, and for this crop irrigation is appropriate.
- 2.3.12 Over all these somewhat cheoretical analyses loom two major facts: one is the high population growth rate, which means that, from now onwards, certain countries which did not formerly have severe food problems will, one by one, reach the final limits of their population-supporting capacity, and must change their technologies (including irrigation as one option); the second is that rainfed systems are vulnerable to the statistical variation of climate, and many countries in the Sahel and the South have recent harsh experience of this. So irrigation as a means towards food security has acquired new significance, particularly in Mali, Burkina Faso, Niger, and (perhaps to a lesser degree) in the SADCC states neighboring Zimbabwe.

- 2.4 The physical environment: geology, soils, and hydrology
- 2.4.1 If we exclude for the moment Madagascar and the smaller island states, the continent has four main highland zones that are the sources of its great river systems. These are:

the Ethiopian highlands	Blue Nile, Atbara, Juba, Shebeli
the Atlas	numerous rather small rivers
the Guinea highlands	Niger, Volta, Gambia, Senegal, Casamance
the central plateau	Zambesi, Limpopo, Congo, White Nile, Tana, Ruvuma

- 2.4.2 In addition, a significant water resource in Africa is its numerous rivers which end in inland lakes or inland deltas: the Shari, Okavango, Gash, Awash and many others.
- 2.4.3 The levels of development of African rivers vary enormously, over the entire possible spectrum from the Nile (which, unique among big rivers in the developing countries, is under total control of even its largest flows) to the Gambia or Okavango, which have experienced almost no development yet.
- 2.4.4 Except along the Nile, physical conditions have not favored extensive development on south Asian models. Africa's landscapes and geological structures are generally older, erosion and sedimentation rates therefore slower, than in South Asia, and so there are not immense alluvial plains of the Asian style, nor large fertile deltas. For these physical reasons, African irrigation systems are smaller and more fragmented. But the physical reason is only one part of this: population density and organizational difficulties are also important reasons why large scale development has not been normal in Africa, outside the Nile Valley.
- 2.4.5 Ground-water development has not yet assumed a very prominent role in African irrigation. Locally (e.g. Libya) it is certainly important, but on the continental scale the problems of fuel supplies have made it unattractive. Africa has only five significant oil producers (Algeria, Libya, Egypt, Gabon and Angola) and fourteen land-locked countries with severe transportation difficulties.

8

#### 2.5 <u>Crops</u>

- 2.5.1 Whereas the primary purpose of irrigation development in Asia is usually to grow a food crop-rice in the south-east, wheat in north India and Pakistan - a great deal of modern African irrigation has been established by governments with quite different (essentially macro-economic) objectives of growing export commodities, or of import substitution. Cotton, in Sudan and Mali, though in Mali it was unsuccessful and sugar, in a large number of countries, are the most obvious examples. Often these systems were established as profitable commercial enterprises; a common theme of the 1960's was their conversion to parastatal authorities whose performance has, on the whole, been disappointing.
- 2.5.2 Egypt is the only country with a highly diversified pattern of food, cash and fodder crops that could be likened to north India and Pakistan.
- 2.5.3 Under the pressures of population growth, these things are perceptibly changing, first of all in the deficit countries of Table 3. Nigeria, most notably, is experiencing a rapid increase in relatively small-scale irrigation for food, especially in the north and center. More of this should be seen in future in the other deficit countries which have reasonably numerous surface water sources: Uganda, Kenya, Ethopia.
- 2.5.4 We should also note the significance of a modern phenomenon: the "peri-urban" agriculture that is springing up (often yielding high private profits) around cities in all parts of the developing world. Whereas national populations are growing at rates of 3 to 3.5%, urban populations grow at rates of 10 to 15% per year, and this creates markets, and rewards, of a quite different order, in a ring of perhaps 30 km. radius around each large city. Irrigation technology and crop choices may be quite different here (eg.emphasis on fruits and vegetables, and more likelihood of investment in wells and pumps).
- 2.5.5 Rice does not have the great significance in Africa that it has in much of Asia. In Madagascar it is central and in several of the smaller west African systems such as Senegal and Sierra Leone, but generally i: is minor, or absent. The prevalence of diversified cropping systems, often growing concurrent crops with quite different water needs, adds an extra parameter (compared to the rice mono-cultures) and complicates the study of problems like inequity.

#### 2.6 Professional manpower

- 2.6.1 Trained manpower resources for the management of irrigation (and for functions like planning and design) are scarce in most African countries. Even the established countries do not have enough professionals. In Sudan there are very few irrigation engineers outside of the Gezira, Managil and Rahad Schemes, although what remains is close to 10% of all African irrigation. In Madagascar too, the range of operation of one trained professional is very large. The 21 countries at the threshold of irrigation development (para 2.1.6) have a general shortage of necessary manpower to get beyond that stage, so the early development often must be by expatriates and multi-national companies.
- 2.6.2 Facilities for training agriculturists or engineers specifically in irrigation management are rare. Egypt, Morocco and Sudan have such courses at Universities, but few others.

#### 2.7 Organizations

- 2.7.1 Irrigation authorities in African countries take many forms, ranging from full Ministries of Irrigation (e.g. Egypt and Sudan) to a complete absence of any governmental irrigation bureaucracy (e.g.Zambia). There is no standard pattern. Integration of the agricultural and engineering aspects of irrigation seems on the whole to be better achieved in the countries that inherited French tradition of education and organization: in the anglophone countries irrigation development often has belonged to an engineering department such as public works or water development, divorced from agriculture, and this has sometimes created on undesirable dichotomy.
- 2.7.2 The largest state irrigation bureaucracies are usually found in the countries where substantial rivers and alluvial plains give opportunities for extensive development, including major river control structures. The Sudan Gezira system is often mentioned as the prototype of such organizations. In this model, the ministry of irrigation and the parastatal agricultural agency have enormous authority to direct farmers' activities: farmers' freedom of choice is very limited. This kind of organization can be interpreted as a case of the state seeking to ensure that it gets the results it requires from very large investments, and arranging an apparatus of tight control in pursuit of this aim.

- 2.7.3 By contrast the countries whose irrigation development has been at small to medium scales may not need such powerful bureaucracies, and much more is usually left to the farmer. In such countries the present trend towards handing over control of systems to farmer organizations is usually quite active. In Madagascar for example the current aim seems to be towards treating the government's role as simply to provide an irrigation facility, and leave its subsequent management as much as possible to the farmers.
- 2.7.4 Large-scale irrigation needs a focus of authority and discipline. Rules of various kinds (as to water distribution, rotations, maintenance work, planting dates) have to be observed by all participants. Shortages of professional manpower at present in many African countries make it difficult to establish effective authorities of the necessary strength. This is a further reason why the small-scale seems to have the better chance of prospering in the immediate future.

#### 3 CURRENT MANAGEMENT PROBLEMS

#### 3.1 Self-management of irrigation systems

- 3.1.1 There is a quite widespread opinion, especially in countries with numerous scattered small systems, that matters would improve if the systems are handed over from government departments or parastatal bodies to some sort of farmers' organization to manage. This is not of course exclusive to Africa, but in Africa Madagascar is actively engaged in the process, and in Burkina Faso and Niger it is already implemented.
- 3.1.2 The choice of organizational structure, the extent of control to be retained by government, and the consequences upon system performance, are all unclear at present. The results of such moves have to be considered in terms of production, equity, and operating costs. Quite possibly, with some types of organization, we should see advantage in one of these directions offset by losses in others.

#### 3.2 Labor constraints and farmer behavior

- 3.2.1 We noted earlier that low population densities in Africa mean, among other things, that labor may be a significant constraint. This is true in a number of countries, but could particularly well be studied in Sudan, where the standard holding size in the Gezira (17 ha) is particularly big, and where controversy about the best method of water supply (basically, night storage or continuous but reduced availability, but there are a number of conceivable variants) is very lively in the light of the imminent rehabilitation of Gezira.
- 3.2.2 The problem is to understand all the many factors that influence a farmer's allocation of time and effort among his various crops and agricultural tasks, of which water control is just one. Not only the farmer, but his seasonal hired labor, needs to be considered.

#### 3.3 Stimulation of the very small scale

3.3.1 As yet, governments have found no successful formula for stimulating the success of very small scale (village or family) irrigation. In Nigeria this sector seems to experience success without much government attention, and many workers have praised the general performance of the informal sector. Could it be improved more rapidly by some suitable program of assistance? Madagascar, Burkina Faso and perhaps Senegal, offer opportunities for investigation of this, as of course does Nigeria itself. 3.3.2 There seems to be a need also to define the sets of circumstances within which the very small scale will flourish. It cannot be spoken of as if it were a universal formula. For example, when usable tracks of fertile soils are not adjacent to the water source, government will usually have to intervene to build the water-transport system. Likewise, where water storage is necessary in order to extend crop seasons, or just for water security, government ordinarily has to provide this facility. In principle, the very small scale seems most relevant either where there is a high stream-density (e.g. Madagascar, the west Africa coastal belt) or where population density and food needs are still low enough to allow them to be satisfied from land close to the rivers and without storage.

#### 3.4 Water-saving technologies

- 3.4.1 We have seen already (Tables 1 - 3) that the availability of land and surplus production potential is very variable across Africa, permitting few general statements. It is similar with water. There are, as yet, not a great many countries where water is really a scarce resource. But, of course, there are some such countries; they will, through the increase of population, become more; and in such countries special problems appear, needing their own special solutions. The most obvious such case is Egypt, where, after the construction of the Aswan High Dam in 1968, few strategies remain for increasing the gross amount of water available. The Jonglei Canal in southern Sudan will, if completed, increase Egypt's resource by some 10 percent; groundwater development may make a similar contribution. At current population growth rates, these measures together buy only an extra 6 or 7 years' time. Re-use of drainage water may likewise add an extra few years; but there seems little doubt that, within the range of planning time-scales, Egypt needs to find ways of adapting her water-use technologies so as to spread the available resource more widely, and to enhance the productivity of its water.
- 3.4.2 Prominent among the possible technologies are sprinklers, microirrigation (drip or trickle), and precision (laser-controlled) land levelling. All these are common features in other systems where water is a limiting factor (e.g. the Murray Valley in Australia, and Arizona) but their use in developing-countries with smallholder systems has not yet had much success due to organizational difficulties, and also to the need (in some cases) to switch to different crops in order to get benefit from these systems. In Africa at present, Morocco is the country with principal experience in this field.
- 3.4.3 Perhaps it should be emphasized that the management need is not for research into the available technologies: there is plenty of that

in the richer countries where those technologies are established. The problem is to identify ways of using these well-established technologies in the context of small-holder communities where (for instance) substantial numbers of farmers will have to join together in some sort of association to meet the capital and operational costs of such equipment; and at present, because the price of canal water is usually low or zero, they may think they get no financial benefit from doing such investment.

- 3.4.4 Further, it may be noted that in the surface irrigation technology that is normal today, farmers have only vague knowledge of their water applications, and therefore derive no practical benefit from the very large amount of knowledge that now exists on crop water requirements. Most of the water-saving technologies make it much easier to measure water use, and so to learn about regulating applications.
- 3.5 Equity
- 3.5.1 The question of equity in water distribution affects the same countries as the previous point; for inequity (although it certainly exists in all systems) is much more serious in waterdeficient systems. When water is abundant, inequity implies waste, because usually the lowest recipient still manages to get enough: the problem then is that some use far more than they need, but in general one need not worry greatly about this. But in waterdeficient systems the power-structure within the user community takes over, and (broadly speaking) the most influential will secure to themselves adequate shares, thus passing an intensified deficiency to those further down the hierarchy of power.
- 3.5.2 Irrigation bureaucracies have the role of trying to counterbalance this process and to reimpose equity in the distribution network. Sometimes (e.g. Sudan Gezira) they seem to manage this rather well; in other places (e.g. Upper Egypt) severe inequity and so-called "tail-end" problems remain acute, and probably get worse with the passage of time. Quite often these inequities are rooted in design and control-facility defects. Equally often, they may reflect the irrigation bureaucracy's own integration into the power structure.

- 3.5.3 In Egypt, the problem is further compounded by physical difficulties like weed growth and siltation, which change system operating characteristics.
- 3.5.4 Equity has been very iittle measured, and not enough is known about its magnitude, trends of change, nor the institutional circumstances conducive to improving it. Egypt offers favorable conditions for such investigation, as also does Morocco, where physical control methods are different.

### 3.6 The planning dimension, and the early phases of introducing irrigation

- 3.6.1 We noted above (para 2.1.6) the large set of countries, 21 in all, which have 10,000 to 50,000 ha of irrigation. All of these are in sub-Saharan Africa. We can call these the countries still on the threshold of irrigation: not yet, usually, having many irrigation specialist personnel nor a strong irrigation authority. This is the biggest set, and it is true to say that this is the most common situation of African countries at present. Of course their food and population situations vary widely: some, like Zaire, do not have great need of moving beyond this phase, but others, such as Kenya and Uganda, Mauretania and Niger are, as we saw in Table 3 (para 2.3.8-10), prominent among those that must expect growing difficulty in feeding their population.
- 3.6.2 It seems, from the large number of countries that get into this "threshold" group but do not move on out of it, that there are special problems associated with this phase. It has been characterized by quite a number of recent failures and disappointments. Countries in this phase lack experience and institutions of irrigation, and seems prone to make planning misjudgments because of this.
- 3.6.3 The questions when, and by what route, to embark upon irrigation: what scales of project to foster, how to help the farmer community over the transition in life-style, how to integrate irrigation with rainfed farming and pastoralism, what institutions to develop (among farmers and within the government apparatus) - all these issues are of high significance to the "threshold" countries. University training in the developed countries, or even in the established irrigation societies like India or Egypt, rarely tells their staff anything useful about how to confront this set of problems.

#### 3.7 Settlements

- 3.7.1 A further large range of management problems, mainly (but not only) affecting the countries that are embarking newly on irrigation, is contained under the general heading of "settlement". New systems need farmers, and the modes of selecting these and allocating land and water rights among them may have much effect upon subsequent success or failure. Failure to take heed of traditional views of water rights has often been criticized; although it is also argued sometimes that the introduction of (for example) storage facilities may,by introducing a new flexibility into flow patterns, remove part of the basis of the traditional arrangements.
- 3.7.2 In general, the role of settlement policy in determining project success is not well established (as a general principle, rather than in occasional cases ) and opportunities to study this occur at present in Zimbabwe, where new resettlement schemes are proceeding; and also in some west African systems, such as the White Volta Schemes in Burkina Faso.
- 3.7.3 This topic does not fit readily any of IIMI's three established themes of study (para 1.1.3) so if it is be adopted it would have to be as part of category (d), other research, and it requires some firmer justification than the earlier issues. We think that this is one of the issues that is more prominent in Africa than in IIMI's first areas of activity. Of course it exists in south Asia (especially in Sri Lanka), but on balance there are far more existing, settled systems in Asia, and conversely less planning of new ones in virgin areas. Further, Africa's low population densities mean that we will very rarely find that the existing local population is sufficient for a new irrigation development (as may often be the case in India, for example): in Africa, importation of selected people into the project area is a normal requirement, and a normal early phase of managing that project.
- 3.7.4 So our justification for proposing the inclusion of this issue is that the farmers are key personnel in the running of an irrigation system, and that their mode of selection and the arrangements made for them (housing, village locations and size, physical and social structures) impact strongly upon the system's subsequent performance.

#### 3.8 Conjunctive operation of irrigated and rainfed agriculture

- 3.8.1 We have observed that much of Africa, and nearly all of sub-Saharan Africa, has rainfed alternatives to irrigation as a mode of production. This does not only mean rainfed an able farming: animal production is also a common mode. There are places where two, or even all three, of these modes co-exist. In such cases irrigated plots will ordinarily be very small.
- 3.8.2 There is scope for studying these combinations. What are their economics? Do food security objectives alone justify their irrigation components? How do farmers distribute their available effort between the different modes of production? For this subject Zimbabwe again offers opportunities of study; so do Senegal, Burkina Faso and Niger.
- 3.8.3 This, like the preceding item, does not fit easily into IIMI's existing program themes. Once again, it exists in south Asia (notably in north central Sri Lanka), but overall has less importance there. The justification is much the same as for the previous point: it is a rather common issue in sub-Saharan Africa, and if the issue is neglected there are likely to be irrigation management difficulties.

#### 3.9 Financing of operating costs

3.9.1 The search for more satisfactory methods of financing operating costs proceeds in most countries at present. It is commonly perceived that arrangements under which the farmer pays either none of these, or else some arbitrary amount that is unrelated to the true costs, put a heavy burden upon the State budget. The move towards self-management has much to do with this: there is an expectation that, if users' committees can be established and can be made strong enough to accept the burden of operating costs, they may be more efficient managers in the sense of keeping control of On the other hand, it is also possible that, if the these costs. irrigation bureaucracy does not directly control maintenance work, this work will not be done, and rehabilitation will be increasingly frequent. Farmers generally may assume that the State will meet rehabilitation costs.

- 3.9.2 Suitable formulae for the sharing, between the users and the State, of the operating costs still need to be found, and IIMI has already begun studies of this question in its Asian programs. Initially, this question can be studied in all parts of Africa: the existing formulae can be compared. At present, changes are envisaged in a number of countries, and when such changes occur there are special opportunities for learning their consequences.
- 3.9.3 This issue is intimately bound up with the question of markets and prices, which is unfortunately too enough ignored as a major influence upon irrigation performance. When irrigated agriculture is profitable, it is likely to be easier to secure payment of operating costs from the users. In several African countries in recent years, market and price liberalization policies have had dramatic effects upon crop production: sometimes much greater effects than could be expected from any other management action. Sudan and Madagascar report this effect, and Nigeria's market driven "informal" irrigation, like the widespread "peri-urban" irrigation are examples of apparently successful development in rather strong contrast to many public-sector developments. In particular, these irrigators make no demand on the State for operating subsidies: so there are lessons to be learned by studying them.
- 3.9.4 This is an issue that is relevant in most countries, but Nigeria and Madagascar may offer especially good opportunities for study.

#### 4 AN IIMI PROGRAM

#### 4.1 Functions

- 4.1.1 IIMI's programs, established already in Asia, contain three functional areas: research, training and professional development, and information exchange. In the Asian programs, research is dominant over the other two, to the extent of 60 - 70% of all efforts.
- 4.1.2 All of these three components should again be present in an Africa program. The balance among them, however, should be different. Moreover, it will not be the same in all parts of Africa, nor at all stages of IIMI's program development.
- 4.1.3 Research is still likely to be at the forefront in programs with the major irrigators: Egypt,Sudan, Madagascar and probably Morocco. These are countries where (except Madagascar) local training facilities in irrigation up to graduate and even doctoral level exist, and the need for IIMI to provide alternatives is not evident. They are countries where the strength and diversity of the professional irrigation service should ensure useful possibilities for collaborative research, and for the translation of research results into practical actions.
- 4.1.4 In the smaller countries it is otherwise. Needs are different. Collaborative research cannot be proposed where there are few possibilities of finding counterpart staff. But in these countries there will be strong demand for information exchange and professional development services. We do not mean to say that there would be no research in these countries, but that it would not take the major role.
- 4.1.5 For these "threshold" countries (as we have named them above, para 3.6.1) there is an additional facility which, we propose, IIMI should prepare to offer: an advisory service, especially focussed upon planning issues. We think that a source of neutral, and free, advice, based on observation and experience of related situations elsewhere, would be much welcomed. It may take IIMI two or three years to develop the nucleus of such a service, but we propose it be incorporated now into IIMI's planning.

#### 4.2 Staff deployment

4.2.1 Tables 1 and 3 which show where existing irrigation is most widespread, and where future food deficits are most likely to stimulate new irrigation developments, help us to form ideas about an appropriate geographical distribution of staff. First, let us set down some general considerations.

- 4.2.2 IIMI is concerned with irrigation management. It is interested in other stages and phases of irrigation activity, if they affect management. For instance, IIMI must become interested in planning and design of irrigation, because bad planning and bad design may produce serious, even insoluble, management problems. But IIMI is not an aid donor sponsoring the development and expansion of irrigation. To study irrigation management, there should be already some useful amount of existing irrigation. Therefore IIMI will be attracted towards placing resident staff in countries which already have much irrigation: those at the top of the list in Table 1.
- 4.2.3 But that is certainly not the only criterion. From IIMI's point of view, its interest in rehabilitation and in community-managed systems draws it also towards countries with smaller systems, and those whose management problems, although smaller in scale, are nevertheless acute.
- 4.2.4 This list is long, and there is no possibility that IIMI will have staff in them all. However, we may set, as a desirable objective, that IIMI should try to ensure that its staff deployment enables it to have a regular relationship, at least at a visiting level, with as many as possible of the 41 countries where irrigation is practiced.
- 4.2.5 This aim can only be achieved by some sort of regional or multi -country assignments of staff. We suggest that the most useful way to organize such a pattern of representation will be by choosing certain key or focal points, in countries where we believe receptivity of IIMI aims and inputs will be high. In these we propose the creation of IIMI's centers of operations. The characteristics of such centers are discussed in section 4.3. In the first place the professional resources available at such a center will essentially be the single resident scientist, with occasional temporary attachments as described in section 4.3.
- 4.2.6 Staff at such a center of operations will have assignments to devote say 60 70% of their time to work in the base country, and the remainder to liaise with a certain set of adjacent countries.
- 4.2.7 This pattern of representation is attractive, because it is capable of growth in a variety of ways, and does not therefore make future adjustments difficult. If available resources were to expand, IIMI will have the option either of strengthening its numbers in a

particular center where, for example, an active resident scientist has stimulated interesting lines of study; or of deciding to open a new office and sub-dividing a region that seems to be too big for one resident scientist.

- 4.2.8 When we try to choose those key countries from which such staff will operate, we may be guided (in part) by Table 3. This indicates which countries face the most serious food-production problems. It is reasonable to expect that interest in IIMI's objectives will be greatest in the countries high on this list, and this view has been confirmed in the findings of the exploratory missions. Thus the first 18 countries of Table 3, all of which face food deficits even if they improve the technical levels of their rainfed agriculture, are all possible staff locations.
- 4.2.9 We now can state three criteria for choice of staff locations:
  - a. extent of existing irrigation
  - b, expected food-production deficit
  - c. regional situation, including transport links to an adjacent set of countries.
- 4.2.10 To this we may also add a criterion which is vague but must be kept in mind: the political and institutional stability of a country. As an international body IIMI would not wish to exclude from its prograd any nation on the grounds that it is undergoing political turmoil, but there are a few countries where the continued disruptive effect of such events may have weakened the relevant institutions to the point where any management problems in irrigation stem principally from this cause, and any conclusions there about management issues would be very suspect.
- 4.2.11 A further consideration is the existence of competent irrigation institutions to which the resident scientist can relate. But this again is not a clear standard or pre-requisite. If, for example, the management conditions in a particular country are very inefficient, some people may say that is precisely the kind of place that needs IIMI. But IIMI is a young institute, and at least in its own formative years, its main function must be the study of management, and the formation of a solid information base from which increasingly good information and advice can be disseminated in coming years. It must beware of tackling the most intractable situations first, and in choosing its staff locations it should look for a certain minimum standard in the national irrigation institutions.

4.2.12 We should also state a selection criterion that we have not used, which is that of official languages. The problems of the existence of francophone, anglophone and other zones in Africa cannot be evaded in regard to training and information matters, and we deal with these below. But we do not think IIMI should subscribe to segregation of countries on this ex-colonial basis. In west Africa especially, resident scientists will have to be bilingual, since there are adjacent pairs of countries in each language group (e.g. Nigeria and Chad, Senegal and Sierra Leone) which may, on other stronger considerations, have to fall within the domain of one resident scientist.

#### 4.3 Characteristics of an IIMI center of operations

- 4.3.1 Before proceeding to the difficult question of choosing an initial set of centers of operation for IIMI in Africa, let us first consider what features we expect to see in such a center, and how it may operate.
- 4.3.2 We have already seen (in paras 4.2.2 4.2.5) the reasons why there should be two basic types of centers: those that deal with one country where there is plenty of existing irrigation, and those which, while they are based in one country and will relate predominantly to that country, nevertheless have an assignment to relate at a lower level of frequency to a number of adjacent countries.
- 4.3.3 The first set seems easier to organize, so let us consider them first. The key person in such a center is clearly the resident scientist. He may come from any one of the several disciplines involved in irrigation. Since, in the foreseeable future, it seems unlikely that IIMI will find the means to give him a permanent colleague from any complementary discipline, it follows that in choosing these resident scientists IIMI will seek people with a broad intellectual range, who are not narrow specialists in single disciplines. We recognize the difficulty of finding these people, but consider it an important requirement.
- 4.3.4 But the resident scientist will not be alone. His work will be supplemented in several ways. Sometimes he will have a visitor attached to his office, under the IIMI fellowship program (see para 4.5.1 a), for perhaps a year or two. These will generally be youngish professionals from other countries, and desirably from other disciplines, and their presence will provide the occasional opportunity for opening a fresh line of research.

- 4.3.5 In these countries, the irrigation bureaucracy is large and there are several institutions with which the resident scientist can work. Research will be his preener as his colleagues with single-country centers.
- 4.3.10 In relation to the other countries of his region, the resident scientist operates at a different level of intensity. He will be able to spend only 5 10% of his time in each; and even less in some larger groupings.
- 4.3.11 We envisage that his task initially is simply to get to know the irrigation institutions and their principal people; and to involve them when he can in IIMI's activities. He should know whom to invite to workshops, and whom to propose for other professional development activities. He will be a channel for passir on information to them about IIMI's research findings elsewhere, and occasionally advising them as to how these findings can improve their own performance.
- 4.3.12 Perhaps most important, he should always be looking out for fruitful research opportunities in these adjacent countries. Although he may not find it possible to devote his own time to these, he should be able sometimes to use the fellowship system in order to place an IIMI person for a limited time in an adjacent country to research a given situation. This may well prove to be one of the best ways of broadening IIMI's geographical range of knowledge into countries whose irrigation activities are not sufficient to warrant a permanent presence.

#### 4.4 <u>Centers of operation</u>

4.4.1 After considering all the criteria in section 4.2, and the specification of a center's typical activities in section 4.3, we propose that IIMI should plan its African operations around nine centers. These centers, and the adjacent sets of countries with which each center would be associated, are listed in Table 4 and outlined on Map 2. In the following paragraphs we indicate our reasoning for each of the nine, and give some indication of their expected working environment, especially the institutions to which they may mainly relate. Table 5 indicates which research questions we believe they should address initially; but it i. to be expected that in practice the considered views of the collaborating bodies, and the personal skills of the resident scientists, will introduce modifications to this.

- 4.4.2 The first three centers in the list, Antananarivo, Wad Medani and Cairo are rather obvious choices. These are in the three countries (Madagascar, Sudan and Egypt) with the most extensive irrigated areas, accounting altogether for 57% of all African irrigation. We envisage each of these as a single-country assignment. We should note that we have considered the possibility of a single center for the Nile Valley (Egypt and Sudan) but do not recommend it. Together the two countries have about 4.2 M ha of irrigation in a great number of major and medium-sized systems, presenting many management problems. We think that these important questions will be addressed much more effectively from two separate centers.
- 4.4.3 In Antananarivo, the main counterpart organizations with whom IIMI should seek to collaborate will be the Ministry of Agricultural Production and Agrarian Reform (MPARA) and the National Center for Applied Agricultural Research on Rural Development (FOFIFA). Madagascar's large proportion of small systems, and its current movement towards self-management of its medium systems, offer interesting opport inities for study. In general the country's agriculture is passing through a period of changes in organization and financing, so management problems are numerous.
- 4.4.4 In Sudan the likely collaborating bodies will be the Hydraulics Research Station of the Ministry of Irrigation, the University of the Gezira, and the Sudan Gezira Board. All of these are at Wad Medani, so that city, rather than Khartoum, should be IIMI's base. The consensus of views expressed to IIMI by Sudanese officials is that they would like IIMI initially to interest itself in the Gezira-Managil Project area. Though it is big, it is less than half of all Sudan's irrigation, so it should be expected that IIMI's interests would radiate in later years to Sudan's many other forms of irrigation. The likely early subjects of study in the Gezira would include the question of appropriate patterns of water delivery (e.g. rotations, night flows) that best suit the farmer's labor situation.
- 4.4.5 In Egypt irrigation research is performed principally by a number of institutes that are collectively grouped under the supervision of the Water Research Center of the Ministry of Irrigation, and this would be the principal body with which IIMI should initially collaborate. In Egypt the problems of large systems have to be studied, and in the special context of highly-diversified cropping, and of incipient water deficiency. Some highlights of such problems have been mentioned earlier in sections 3.4 and 3.5.

- 4.4.6 Continuing through the list in Table 4, we come to Morocco. As Table shows, it has the fifth largest area of irrigation on the continent (and we have observed, para 2.1.5, that the figure may be greater), so there is evidently a case to regard it also as a single-country center for IIMI. However Table 1 also shows us that the three other Mediterranean countries are also all in the top ten in extent of irrigation, while Table 3 puts them all also in the top ten in regard to insufficiency of rain-fed capacity. Moreover, the four countries have a number of similarities in language, culture, topography and hydrology that make them a rather natural regional grouping from IIMI's viewpoint. If IIMI's center in Morocco were given a role limited only to that country, it would seem desirable also to propose a center for the three others; but we regard that as an inappropriate solution at this stage of IIMI's development, and prefer to envisage that a base in Rabat would be related to the three adjacent countries along the lines proposed in paragraphs 4.3.9 - 4.3.12.
- 4.4.7 The principal partners for IIMI in Morocco should be the Hassan II Agro-Veterinary Institute at Rabat, and some of the nine Regional Offices for Agricultural Development. Prominent subjects of study would include the interaction of design and management, and the financing of irrigation costs. A number of other possibilities were identified in the report of IIMI's exploratory mission of May 1985.
- 4.4.8 The group of countries around the western coast spans two very different climatic regimes, from the arid and semi-arid conditions of Mauretania and northern Senegal, where the Senegal River constitutes the major agricultural focus, to the seasonally very wet climates of the states between Gambia and Liberia, where irrigated rice, usually in seasonal swamps, is significant. Senegal, combining parts of both zones, and having the greatest amount of irrigation at present, seems the natural place in which to locate a center.
- 4.4.9 Alternatively, it may be considered possible to associate these countries with the Sahel group that is discussed next, and develop one single center for them all. However, since this area has a large number of comparatively small states, this would mean that the resident scientist would have to get to know a large number of different national facilities and institutions in order to work effectively, and we find it hard to apply the kind of organizational models we have conceived in section 4.3. We think that the western set, especially Senegal, is important enough to justify a local IIMI center; and the same can be said of the Sahel group.

- 4.4.10 Within Senegal we propose that IIMI be located at St.Louis rather than Dakar. The most important and interesting development, currently and in the coming decade, is the harnessing of the Senegal River by dam construction, which will change the modes of irrigation in the lower river and delta. The implementing organization SAED (Society for Management and Exploitation of the Lands of the Senegal Delta and the Senegal and Faleme Valleys) seems to be the most appropriate body with whom UIMI should collaborate, and its headquarters are at St. Louis which is in the delta. Also at St.Louis is the training institute CNAPTI (National Center for Application and Development of Irrigation Techniques). Other relevant bodies with whom IIMI would interact will be the Senegal Institute for Agricultural Research (ISRA), and the Organization for Development of the Senegal River (OMVS: a joint Mali-Mauretania-Senegal body), both of which are at Dakar, and the West Africa Rice Development Association, whose headquarters are at Monrovia but which also operates in Senegal.
- 4.4.11 Early subjects for research for IIMI's St.Louis center will probably focus on the many human and institutional issues arising as a consequence of the change in control of the Senegal river, and the implied change from informal to formal irrigation arrangements. These include resettlement, the planning and financing of institutional arrangements, farmer behavior and reaction to the transition.
- 4.4.12 Next we consider the Sahel group of countries, those immediately south of the Sahara. As Map 2 shows, we propose treating as a related group, for IIMI's purposes, seven countries of which three (Mali, Burkina Faso and Niger) are in the Sahel proper, and include much desert, plus the four coastal states to the south of these (Ivory Coast, Ghana, Togo and Benin) which have a strong graduation of climate from the wet coastal belt to semi-arid conditions in the north.
- 4.4.13 It seems more difficult here than in some of the other groupings to select the most suitable base for IIMI. The area has three major river systems (Senegal, Volta and Niger), but in most of the countries there is a lot of informal or village irrigation, much of it using the many small rivers that drain from the plateau region of Burkina Faso. Mali has most irrigation among these countries, but its major authority, the Office du Niger, has been one of the least successful irrigation bureaucracies in Africa, and does not seem to offer the minimum conditions mentioned in para. 4.2.11.

- 4.4.14 The coastal countries offer other difficulties, although on the grounds of communications Abidjan or Lome might have attractions. But in all these countries the irrigation is in the north, quite far from the coastal capitals. Also the wet coastal belt offers good food-production resources, so the motivation towards irrigation studies in these countries is likely to be less powerful than in the drier Sahel countries.
- 4.4.15 The special difficulties of the Sahel countries through the past 15 years are well known, and we think that IIMI should if possible be represented there. This seems to imply a choice between Ouagadougou and Niamey, and, of these two, we think that Ouagadougou should be preferred for three reasons: its irrigation development will be based on small to medium systems which seem to promise the best opportunities for success in this environment; the city is already the base of a number of international bodies (notably the Permanent International Committee to combat the Sahel Drought, CILSS, and the International Committee for Hydraulic Studies, CIEH); and it also contains one of the most prominent francophone teaching establishments with irrigation interests, the International School for Rural Development Engineers, EIER.
- 4.4.16 Organizations with which IIMI would expect to collaborate are, within the Burkina Faso government, the National Office for Dams and Irrigation Management (ONBAH) and the Volta Valleys Development Authority (AVV); and on the international level, CIEH and EIER (above). Research topics would probably include the ways of promoting self-managed and small-scale systems, as well as resettlement, and the use of conjunctive irrigated and rain-fed farming systems.
- 4.4.1; Nigeria is (like Morocco) a country with a great deal of irrigation. But unlike Morocco, relatively little of it is in the public systems. Formal irrigation in Nigeria is rather recent, and has not so far achieved a distinguished record. The management reasons, both for the lack of success in the state sector, and the flourishing of the informal sector, seem to offer interesting topics for study.
- 4.4.18 We suggest that, although the extent of Nigeria's irrigation seems to justify a base for that country alone, IIMI should nevertheless include with it Chad and Cameroon, which would be hard to associate with any of the other proposed centers.

- 4.4.19 IIMI has not yet been able to include a visit to Nigeria within its exploratory program, so we do not at this stage wish to propose the specific institutions with which its center should collaborate. Nigeria has quite a large number of possible institutions, because of its federal structure and its large river basin authorities. It may be that, because of the apparent importance of informal irrigation in Nigeria, a university may be a more appropriate collaborator than an irrigation bureaucracy here. Ahmadu Bello University at Zaira is one possibility.
- 4.4.20 Since irrigation is predominantly in the semi-arid north, Kano (or possibly Kaduna) would be suitable as a location for the IIMI center.
- 4.4.21 We may omit a large area south-east of Nigeria from IIMI's interests because these countries (Zaire, Gabon, Congo and Central Africa) have high rainfalls and little need of irrigation.
- 4.4.22 In eastern and Southern Africa irrigation is rather new, but has been given added impetus by recent droughts. Nevertheless there is a lack of obvious locations for IIMI, because nowhere is there much existing irrigation. We propose that in the south IIMI base a center at Harare, for two reasons: Zimbabwe has the largest amount of irrigation in the region, and the SADCC (South Africa Development Coordination Conference) regional grouping, although its secretariat is in Botswana, has assigned to Zimbabwe the leading role in its food security program, within which irrigation management is a component. Further, Zimbabwe is likely to have a significant number of new resettlement projects with irrigation, because of land transfers following decolonization.
- 4.4.23 We envisage that the IIMI center will collaborate, at the national level, with Agritex, the technology and extension wing of the Ministry of Lands, Agriculture and Rural Development, and the University of Zimbabwe; and at the international level, with SADCC.
- 4.4.24 Subjects of study will probably include the planning and financing of small-scale systems, as well as resettlement and conjunctive irrigated/rain-fed farming.
- 4.4.25 In East Africa there is less present irrigation than in any of the other regions, and so we have given special thought to the question whether IIMI should be represented there. We reach the conclusion that it should. This area, including Kenya, Ethiopia, Somalia, Uganda and (probably) Rwanda and Burundi, faces a diverse collection of difficult problems. Their problems differ, but the unifying factor is that they all face serious food deficits, either now or imminently. Table 3 confirms this: all these six countries appear in the top 18 deficit countries of that table.

- 4.4.26 This situation will give powerful impetus to new irrigation development in these countries, especially the drier three, Kenya, Ethiopia and Somalia. But irrigation is starting from a rather small base, and no very long peasant tradition of irrigated farming, so it is likely to encounter many management difficulties. Major resettlements will be an ingredient, as on Kenya's lower Tana or Somalia's Juba River, where pre-irrigation populations are quite low. In addition, Somalia faces a major human problem in the need to adapt to irrigated farming people from an old-established pastoral culture.
- 4.4.27 We propose Nairobi as the center for this area, since it offers the best communications within the area, as well as probably the best institutional environment. Addis Ababa seems a less satisfactory alternative, since the poor state of relations between Ethiopia and Somalia seems likely to inhibit the possibility that an IIMI person placed there could have easy contact with Somalia.
- 4.4.28 As with Nigeria, we prefer not to specify in more detail IIMI's pattern of relationships and research interests in Kenya and East Africa, until it has been possible to send an exploratory mission there, which we hope can happen during 1986.
- 4.4.29 The foregoing paragraphs have given our reasoning for proposing that IIMI establish nine centers of operation across the African continent. In section 4.10 we consider the phasing of initial steps towards establishing this network, while section d 4.9 deals with program management and coordination.

#### 4.5 Modes of research

4.5.1 It was noted earlier (section 4.1) that it is not expected that research will be the majority function in all the above countries. If we assume that resident scientists will be situated in each of the 9 centers suggested in Table 4, then it is likely that the first four (i.e. in Egypt, Sudan, Madagascar and Morocco) would spend the major share of their time on research; but the other five will probably devote a greater share of time to professional development and information work.

- 4.5.2 However, it should be expected in these latter countries also that research projects will have a significant role: they should be the main means by which the resident scientist, and through him IIMI in general, learn the details of country problems and so improves his capacity to be useful; and they should also be the vehicle by which the country's experiences contribute to IIMI's research networks and its world view of irrigation management. We should not expect therefore that research would occupy less than about one-third of the effort of any of the resident scientists.
- 4.5.3 The normal mode of research will be collaborative programs in which the IIMI resident scientist will work with a local institution. The type of institution selected will vary: irrigation departments (especially if they have a research or evaluation wing), universities, governmental agricultural research institutes, institutes of management or administration, institutes of social or rural studies, all are potential partners for IIMI. The criteria of choice will, primarily, be motivation, capacity, and relevance to the selected problem. In section 4.4 we have indicted potential initial collaborators: but it must be hoped that through time many more links can be forged by the resident scientists.
- 4.5.4 African institutions often suffer from serious practical constraints in financial resources, affecting such essential aspects as transportation to visit field sites with adequate frequency; so IIMI should anticipate that its need to give material support to its collaborators will be significantly more than in Asia.

## 4.6 Initial research topics

- 4.6.1 In section 3 we have given a set of relevant and researchable topics, which fit well into IIMI's already established set of themes (para 1.1.3 ), and which should therefore contribute new sources of knowledge into IIMI's total program, as well as being of value within the proposed host countries. In section 4.4 we have indicated our expectation as to likely initial subjects of research.
- 4.6.2 The projects actually chosen as starting-points will depend on the outcome of negotiations with each host country after, and if, this paper is approved. However, to indicate IIMI's present hopes,

Table 5 gives a list, for each of the 9 proposed residenc-scientist locations, of the potential research topics that might be taken up there; and the part of IIMI's established program to which they relate. We do not at this stage find it appropriate to name specific irrigation systems as research locations: without doubt, proposed host countries will wish to give thought to this, and nontechnical factors such as logistics cannot be ignored.

## 4.7 <u>Professional development</u>

4.7.1 IIMI has already established certain patterns of professional development activity. These are:

a. Workshops, at Digana and elsewhere, which aim to bring together small groups of comparatively experienced professionals from several countries for periods of the order of one or two weeks to discuss restricted topics in depth, leading usually to the production of a publication that makes the participants' views more widely known.

b. Short courses of training, especially a six-week course funded by the Economic Development Institute of the World Bank. Such courses involve the development of substantial amounts of lecture material by IIMI's own staff, and are therefore most effective, as a use of IIMI resources, if they can be repeated, perhaps annually or in more than one venue.

c. Fellowships at master's, doctoral and post-doctoral levels, where IIMI can make available opportunities to work in one of the countries where it has a collaborative program and a research scientist.

d. Special awards: these are intended to bring young professionals to IIMI headquarters from Asian, African or Latin American countries for periods of two to four months during which they can advance, and if possible publish as part of IIMI's general information output, research or case studies from their own countries.

e. On-the-job training: this takes place principally within the collaborative research projects in the field, and is essentially a transfer of technology from the resident scientist and occasional IIMI visitors.

- 4.7.2 It is envisaged that all of these modes of professional development would continue in relation to Africa; and they should be intensified (in comparison with Asia) because there are fewer relevant training institutions in Africa, and there is a widely perceived need for this class of input from IIMI.
- 4.7.3 Careful consideration must be given to the particular question of expanding item (b), short courses, and establishing regular annual courses aimed probably at middle-level management both in the field and in the headquarters of the African irrigation bureaucracies. This sort of input would, we have no doubt, be welcomed and would be useful in fostering awareness of the human, institutional, ecological and other non-physical dimensions of irrigation management: aspects that are not always well taught in the primary degrees of such personnel, whether they have African, American or European education.
- 4.7.4 But it must be noted that, of the five modes of professional development cited in para 4.5.1, this is the most expensive in IIMI's staff resources. The expenditure of effort will be justified only if such a course can be established on a repetitive (but of course evolving) basis, preferably at the same center each year. Therefore, IIMI should secure guaranteed financial support for say 4 years for this specific venture, before launching it.
- 4.7.5 Language problems will present new complications in IIMI's Africa programs. In Asia, English can be treated as an acceptable mode of communication in virtually all the relevant countries except Vietnam. This is not the case in Africa, where French and English are used as technical media to about equal extent, and (in the northern countries) a significant proportion of professionals would prefer to use neither, and have Arabic as their official language, while for a few countries Portuguese has this status. Even if IIMI itself puts bilingual staff in the field, the training problem is not solved, as few national staff in Africa are bilingual in French and English.
- 4.7.6 For short-course development, on the pattern described in paras 4.7.3 - 4, it seems inevitable that course material would have to be developed in both languages, and delivered at two centers, one anglophone, one francophone. This of course adds greatly to costs, and reinforces the cautious approach outlined above.
- 4.7.7 We see no immediate prospect of IIMI establishing Arabic or Portuguese language professional development facilities.

- 4.7.8 There are a small number of existing institutions in Africa teaching aspects of irrigation management: we have not compiled an exhaustive list, but may mention as examples the Hassan II Institute in Morocco, the University of Gezira in Sudan, Mananga Agricultural Management Center in Swaziland and L'Ecole Inter-Etats d'Ingénieurs de l'Equipement Rural in Ouagadougou. It may be useful for IIMI to assist and strengthen the development of such centers, for example by financing a few African students each year to take up places in them.
- 4.7.9 Initially, IIMI will not be familiar with the capacities, curriculum content and facilities of the available institutes in all the main linguistic zones; so it is proposed that a staff member make a tour especially to acquire this information. Such a fact-finding exercise could usefully be extended subsequently in order to ascertain the true size of the training need; just how many new professionals (and others) are needed annually, and to what extent can the available institutions satisfy this requirement?
- 4.7.10 It is envisaged that all resident scientists will seek to arrange the use of a significant proportion of their time on professional development work. The categories listed in para 4.7.1 use the personal input of the resident scientist only in Item (e), On-the job training. The resident scientists posted in Africa should be expected to seek out other modes: for example, offering courses of lectures on irrigation management within already-established local training schemes in agriculture or irrigation.
- 4.7.11 Because of the frequency with which training needs were mentioned to the exploratory missions, we have considered carefully the possibility that IIMI might seek financial sponsorship to enable it to establish a special irrigation management training center for Africa. Such an institution would engage considerable resources of staff and money, perhaps including capital for a building, and would need certain guarantees of permanence of a more solid kind than is essential for the other elements of the program. We therefore assume that, if this were thought a suitable idea, it should be regarded as an independent entity to be negotiated separately from the operational strategy dealt with in this paper.

- 4.7.12 After consideration, we do not feel ready to put this idea forward at present. Our reasons are that we feel very doubtful of the possibilities of securing sufficient students, and staff of adequate calibre, for such an institute as an independent body. Staff and courses would have to be fully bilingual in French and English. We feel that the attractions of a purely teaching role, without a research component, may not be sufficient to ensure that we could maintain high staff quality; and we are also not yet sure that the demand, in terms of numbers of potential students, is great enough for a full-time institute. Several of the principal irrigation countries have institutes of their own, and the demand for training in the others, although it is strong, may not add up to enough in total numbers.
- 4.7.13 The last point in this connection is that we feel that at this present time IIMI does not have the answers to the major management issues in Africa. There are many matters that remain highly controversial or speculative: the night-storage issue in Sudan, the consequences of the transfer from State to community control in Madagascar, the inequity problems in Egypt, the best ways to balance mixed irrigated/rainfed/pastoral systems in Senegal or Niger, and many other prominent current issues can be cited, concerning which we think it is not yet possible to predict the consequences of management policies. In such areas better knowledge must grow out of field research, and IIMI's capacity to impart such knowledge (i.e. to train managers) should be much stronger as time passes.

## 4.8 Information

- 4.8.1 In its information exchange programs, as in professional development, IIMI should expect to continue the same basic modes of operation that it has already begun, but with certain modifications to take account of the different circumstances obtaining in Africa.
- 4.8.2 The language problem has already been noted, and is more acute in this area. It is envisaged that all information material intended for dissemination in Africa should be prepared in both English and French versions.

4.8.3 IIMI's activities already planned or existing in this field are as follows:

a. Documentation center at Digana

b. Newsletter (at first jointly with the Overseas Development Institute in London; later to become IIMI's own principal means of regular communication with the irrigation management community)

c. Case studies (stemming principally from the Special Awards, para 4.7.1.d)

d. Briefing papers (information on specific management techniques, intended for practicing managers)

e. Discussion papers (for dissemination of ideas, including the outputs of workshops, see para 4.7.1 a)

- 4.8.4 In Africa there are particular difficulties about the availability of information to irrigation managers. Systems of information transfer, storage and reproduction are often inadequate. It is often quite difficult for a researcher to trace, or even know of, prior or parallel work in his own country. Extremely little of this material is accessible to another worker in a neighboring country, so people do not sufficiently benefit from each other's experiences. The vast majority of writing about African irrigation, in the international literature, is by non-African consultants or academics. Even this is published in a wide range of different journals and congress proceedings, which are not normally available at African libraries. International irrigation congresses have unfortunately very low rates of African participation. All these are matters on which IIMI can stimulate some changes.
- 4.8.5 This should not be interpreted to mean that African material, produced by Africans, does not exist. On the rare occasions when irrigation conferences have been held in Africa, the level of participation and written contributions shows that there is a latent body of relevant and interesting information.
- 4.8.6 IIMI may help to alleviate some of these problems by organizing a series of professional workshops within Africa, inviting prior papers from at least a proportion of the African participants, and publishing the proceedings in its Discussion Paper Series. The success of a venture organized on these lines in Sudan with Ford Foundation support in 1984 shows that it can be fruitful.

- 4.8.7 IIMI does not want to see its Africa program develop too much of a separate identity: it is concerned, on the contrary, that should not happen, and that the Africa program should be well integrated into its overall programs For this reason, it does not propose to establish any separate series of publications explicitly intended for Africa. That is not to say, however, that it is not acknowledged that Africa has peculiar management issues of its own, and it may from time to time seem appropriate (for example) to produce an "African Supplement" of the Newsletter, in order to address these peculiarities.
- 4.8.8 Within the general category of information work, but in addition to the services enumerated in para 4.7.3, we should include the giving of advice to irrigation authorities and irrigation managers by IIMI's resident scientists. It is to be expected that requests for advice or opinions on specific difficulties will come particularly from those 25 countries (Table 1, lines 16 to 40) where irrigated areas are rather small. These countries experience special difficulty in the planning process. Irrigation bureaucracies usually begin as a small nucleus composed primarily of engineers, and may therefore not be good at handling the human, institutional and environmental dimensions of irrigation: it is in such areas that major management problems are apt to appear, and IIMI, through its researches should become an important source of knowledge and advice about them.
- 4.8.9 As with its professional development work, IIMI should expect to see its capacities to give information and advice grow as time passes. Indeed there will be something seriously amiss if they do not. Resident scientists should be encouraged to try to answer the practical questions that may be directed to them by irrigation managers in the field; this is as good a way as any of ensuring that their research work maintains its relevance to real problems, and often a new research idea will arise from the fact that we find we are unable to provide the answer to such a question.

### 4.9 Program management

- 4.9.1 In section 4.4 we have put forward a scheme whereby IIMI would develop its operations on the basis of nine centers distributed across the countries of Africa that use irrigation. Those centers will initially consist of single resident scientists with ancillary staff and occasional professional attachments as described in section 4.3. The pattern, however, is a flexible one capable of growth in the future if resources allow that.
- 4.9.2 In this section we consider how these nine dispersed centers can be managed: how to solve their routine administrative and technical problems how to harmonize the activities of the nine into a consistent program for all Africa, and how to integrate their work into IIMI's total program.
- 4.9.3 It seems likely that the five centers proposed in west, east and southern Africa (St.Louis, Ouagadougou, Kano, Harare, Nairobi) will face more complicated administrative problems than the other four (Antananarivo, Wad Medani, Cairo, Rabat) which are based in countries where strong irrigation organizations exist and where the center's relationships and tasks can be expected to be easier to define and organize. In each of the other five, staff are expected to relate to several countries, and the counterpart organizations in their base countries will be less strong. Travel, and general administrative and logistic problems, will occupy more time. In some of the centers there will no doubt be pressure for the resident scientist to manifest more activity in adjacent countries than this plan envisages.
- 4.9.4 In short, we should anticipate that the centers in these five places will face more awkward problems, both technical and nontechnical, and that they will more often need support. Therefore, we propose the establishment of two regional offices, one for West Africa (which will embrace the areas of the St. Louis, Ouagadougou and Kano centers) and one for East and Southern Africa (which will deal with the Harare and Nairobi centers).
- 4.9.5 The establishment of these regional offices is proposed as the second stage of the program development. Initially, we propose to recruit and deploy the nine resident scientists: the next step will be to create the two regional offices to support operations in the more dispersed parts of the program.

- 4.9.6 We do not at this stage specify where these regional offices should be. This decision need not be made yet, and will be influenced by IIMI's further experience during the early stages of the program. It may seem appropriate to convert one of the centers into a regional office; it may on the other hand seem better to make this step the opportunity of opening a permanent base in another country.
- 4.9.7 We envisage that the regional office will relieve the resident scientist of some of his administrative tasks (because we must always take care to ensure that he is primarily involved in his technical work); but also the regional office should be a source of professional support in disciplines other than his own.
- 4.9.8 The size of a regional office is not easy to foresee now, as their creation is some distance ahead, and the available resources are not known. However it may be hoped that there will ultimately be a core of about three professional staff there. There will probably not be temporary professional attachments (e.g. fellowships) on the lines described in section 4.3: the appropriate level for those people will still be the centers, from which the field work will still be run.
- 4.9.9 Initially, the overall management of this program will come from IIMI headquarters at Digana, where the Director of International Programs will be the responsible person. However, the problems of travel and communication will probably make that an unsatisfactory formula for the permanent or long-term basis. Therefore we envisage that there will be a Director of the Africa Program, appointed at the same stage as the two regional offices are established. As with those offices, we do not think it necessary at this stage to propose where this Director should be situated, but he would have his office somewhere in Africa.
- 4.9.10 This management structure is illustrated in Table 6. In this we show, under each of the centers, the list of associated countries, as in Table 4. However it seems reasonable to expect that, after the establishment of the regional office, some or all of the functions relating to these adjacent countries will pass from the centers to the regional offices, leaving the resident scientists more free to concentrate upon research in their base countries. The exact apportionment of duties between the centers and the regional offices may not be the same in every case.

- 4.9.11 For harmonizing the program throughout Africa, the resident scientists, together with those at Digana principally concerned with the Africa program, and in later years those at the regional offices, should meet in Africa once a year, probably at each of the nine centers in turn. It should often be possible to combine these gatherings with a workshop of a more general kind.
- 4.9.12 The staff of the Africa program must also visit IIMI headquarters at Digana regularly, in order that they keep abreast of the Institute's other programs, and also to ensure that the Africa program continues to be well coordinated into the whole program of the Institute. We expect that they would visit twice yearly: once when all should come simultaneously for a program review, when common administrative issues like new staff or projects, transfers and replacements, budgets and so forth, can be dealt with, and once when the resident scientists may come individually, with the emphasis then upon technical rather than administrative questions, especially involving the people at IIMI who are managing network research.
- 4.9.13 As time passes, resident scientists should in some way rotate between the various posts; they should probably not stay too long at any one place, although on the other hand their tour of residence must be long enough to ensure that they become thoroughly knowledgeable about their area's problems. It is likely that a 3 or 4 years tour should become the norm, but this should be flexible. Initially, resident scientists should have a 2-year contract of service.

## 4.10 Phasing of the program

- 4.10.1 The program outlined in the preceding sections is comprehensive, in that it describes a full deployment of staff covering virtually all parts of the continent where significant amounts of irrigation are carried on, and it gives a set of functions and research issues on which these staff may, in the first instance, be assigned to work.
- 4.10.2 In this section we consider the stages that must be gone through ic order to arrive at the point where this full scheme is in operation.

- 4.10.3 It is not possible to set this out as a tidily phased program: there are too many unknown factors, such as staff recruitment, funding, and the course of negotiations with the proposed base countries. We therefore try to give an indication of the steps envisaged, and some suggestion of action priorities; but with the full knowledge that circumstances may cause some of these to be reversed in practice.
- 4.10.4 Before any staff can be assigned, the first stage must be negotiation with each of the nine base countries in turn, to establish their willingness to accept the resident scientist on the general basis proposed in this plan. Aspects that will have to be clarified to mutual satisfaction include:

a. Acceptability of multi-country assignments, including such matters as multiple-entry visas; ease of access for nationals of the neighbor countries who may wish to visit the IIMI resident scientist; adequate freedom in regard to foreign exchange rules.

b. Designation of the institutional framework within which the resident scientist will function: e.g. whether he will be placed within an existing institution or not, whether (and how) he must obtain clearance to pursue research interests within the country, and so on.

c. Freedom for IIMI to publish its research findings.

d. The extent to which the national government will meet local costs such as office or residenticl accommodation, ancillary staff, and transport.

4.10.5 Separately from these administrative questions which aim simply to ensure that IIMI resident scientist can function as intended, there will have to be technical negotiations on the proposed work plan, in which the appropriate collaborating organization must be identified, research topics and sites agreed, and work plans formulated. This project definition phase can, on hope, run in parallel with the administrative negotiations.

- 4.10.6 These processes have been prepared, in some of the countries, during the exploratory missions in 1985: in those countries, particularly Morocco, Sudan and Burkina Faso the idea of a resident IIMI presence has been discussed in some depth with relevant people; in Senegal, Madagascar and Zimbabwe likewise some preparatory expectations have been raised and acceptability has been established in principle; there has been no direct IIMI approach yet to Egypt, Kenya or Nigeria.
- 4.10.7 The phase of administrative and technical negotiations can probably be expected to last for between 6-12 months in each case. A further period of the same order will then elapse before the resident scientist is in place. IIMI will aim to engage people of high calibre and experience for these posts, and such people will, in general, be actively engaged is on-going work and will not be instantly available.
- 4.10.8 Table 7 contains a chart suggesting the possible phasing of these various preparatory steps, up to the point where the two regional offices for West Africa and East and Southern Africa came into existence. It is based on a division of the nine centers into three sets of three.
- 4.10.9 First we suggest that IIMI should establish its centers in Rabat, Ouagadougou and Wad Medani. There is a combination of reasons for these choices: contacts have already indicated good levels of local interest, the immediate research opportunities are promising, and (in the particular case of the Sahel zone) need for action seems great.
- 4.10.10 Next IIMI should establish its presence at Cairo, Antananarivo and St Louis; and the third stage should include Harare, Kano and Nairobi.
- 4.10.11 A further exploratory mission or missions, on the same lines as those already accomplished in 1985, to include Egypt, Nigeria and Kenya, should be organized at an early date. Since this need not involve any commitment of new resources, it seems that this is a step that can be taken during the period when this plan is under consideration, in the first half of 1986.
- 4.10.12 The last stage envisaged in Table 7 is the creation of the two regional offices. If, at that stage, the availability of resources obliges IIMI to make a choice as to which to concentrate on first, we suggest it be the West African one. The amount of irrigation there is much more than in East and Southern Africa, and the need seems at present more acute.

- 4.10.13 The professional development element of the program does not have to wait until the resident scientists are in place. IIMI can begin a program of seminars and workshops in Africa, and can invite African irrigation staff, especially (but not only) from the nine proposed base countries, to its forthcoming workshops, courses, and other related activities at Digana and elsewhere. We suggest that IIMI begin plans now for one such event in Africa each year. alternately in French and English.
- 4.10.14 In Table 7 we indicate the phases leading to the complete establishment of the program. We do not indicate the lengths of these phases. That will depend upon the resources IIMI is able to devote to this progra

## 5 DIRECTOR GENERAL'S RECOMMENDATIONS

## 5.1 Background

- 5.1.1 The first four chapters of this report and associated tables and figures were drafted in January 1986 following extensive visits by the authors to the relevant countries. The draft was circulated to a limited number of well-informed people who were in a position to make substantive comments on its main conclusions. This chapter represents the Director General's recommendations for an IIMI strategy in Africa based on the report, reactions to it, and discussions with a wide range of people concerned with IIMI, irrigation and Africa.
- 5.1.2 The recommendations are organized around the four following issues.

#### 5.2 Program

- 5.2.1 It is clear that almost all of the IIMI program has relevance to Africa. Research in all three primary Program Areas would find relevance in one African country or another. It is recommended that IIMI not reorganize its program focus to relate effectively to Africa.
- 5.2.2 The relative importance of the three Program Areas to individual countries of Africa varies sharply according to the state of irrigation development, numbers and quality of irrigation officials, and other factors. One cannot expect all aspects of IIMI's program to find expression in one country.
- 5.2.3 Shifts in emphasis from IIMI's current program will be necessary to make it more relevant to most of Africa. Specifically, it is recommended that greater relative attention be given to professional development, information exchange, and farmer-managed irrigation issues than IIMI now gives them, in planning a program for Africa.
- 5.2.4 In considering the tradeoffs between trying to mount one single program for all of IIMI vs. allowing IIMI activities to develop program content of their own, it is recommended that the Africa activities be planned within the three primary research Program Areas plus Professional Development and Information Exchange, and that African countries be given opportunities to participate in the network activities under development by IIMI in Asia and elsewhere. But the field research activities taken up in Africa should be determined largely by local conditions, not IIMI's Asian experience.

## 5.3 Locations, scope and phasing

- 5.3.1 The nine locations suggested for inclusion in an IIMI Africa program are representative of important regions, and reflect a representative range of irrigation management issues.
- 5.3.2 It is recommended to adopt a three-tiered selection criterion for considering inclusion of locations. <u>First</u>, some locations are recommended because they are important to IIMI's current program. These locations tend to be country-specific in the sense that relatively little carry-over can be expected to other countries. Highest priority locations in this category are Morocco and Sudan, followed by Madagascar and Egypt.
- 5.3.3 <u>Second</u> some locations are recommended because they reflect more generalizable conditions present in several countries; in these cases the final selection of location and even country should be left open for further investigation, and the possibility of subregional association seriously considered. It is recommended that IIMI explore the possibility of a sub-regional office in one Francophone West African country, and that its location in Burkina Faso, Mali or Senegal be addressed. After IIMI has gained experience with this model, a similar approach should be made in respect of countries in Southern Africa.
- 5.3.4 <u>Third</u>, it is recommended that IIMI initiate relationships with those additional African countries suggested in the report, or with other countries which may appear suitable, only after the Institute can judge the best way to proceed based on experience in the early relationships.
- 5.3.5 In summary, it is recommended tha: IIMI explore as soon as practicable the establishment of (A) participating IIMI units in Morocco and Sudan along the lines suggested in the report, i.e., with one or two resident scientists in each country; (B) a subregional subcenter in an appropriate West African country with three to five internationally-recruited staff.
- 5.3.6 The Institute should strengthen links with other countries identified in the report, and some not yet identified such as Somalia, by a series of visits, invitations to workshops, and other forms of interaction. IIMI should pay particular attention to developments in Madagascar and seriously consider a location there for a possible resident scientist when the initiative recommended in section 5.3.5 above is well in hand.

- 5.4 <u>Staff</u>
- 5.4.1 IIMI's existing criteria in staff selection appear satisfactory in recruiting staff to positions in Africa, but greater emphasis is needed in some areas than others. Recognizing that IIMI cannot have both breadth and depth in all qualities on such a small staff, it is recommended that the Institute give special attention to French language ability in most of its African positions.
- 5.4.2 It is recommended that IIMI establish a new position of Director International Programs with responsibility for developing relationships with countries and Institutions outside of Sri Lanka, including those in Africa. Based on experience gained during 1986 and 1987, IIMI should evaluate whether an additional position of Director Africa Programs is also needed.

### 5.5 Financial support

- 5.5.1 There is evidence of substantial support for the IIMI-sponsored activities in Africa outlined in this report. The Director General has reason to believe the Ford Foundation, World Bank, IFAD, EEC, and the governments of France, Italy and US may wish to share in supporting different elements of IIMI's activities in Africa, and other donors would probably be receptive too. The approximate level of indicated support from the above donors is on the order of US\$1.5 million per year for at least three years, but it is emphasized that these are not commitments.
- 5.5.2 Much of the donor support for an IIMI program in Africa will be special-project support tied to activities undertaken at specific African locations. Unless explicit provision is made in these grants to strengthen IIMI's headquarters capacity through core support, an ambitious African program will weaken IIMI's overall capacity. It is therefore recommended that all support for African programs include a component of support to IIMI headquarters. Initial discussions with Ford Foundation and World Bank along these lines has indicated the possibility of 50 percent of those grants supporting IIMI's overall capacity in relating to work in specific African countries.

Irrigated areas and populations in 48 African countries.

			TIVATED		COUNTRY AREA		PULATIO	
		IGATED 1982	RAINFED 1982	RAINFED POTENTI	• •	1982	2000	2025
•	Rown	o ( 7						
1 2	EGYPT SUDAN	2.47 1.70	10 60	1.04 56.22	99.1 250.5	44.06	65.20	
2	MADAGASCAR	0.96	10.69 1.55	32.77	250.5 58.0	19.45 9.22	32.93 15.55	
4	NIGERIA	0.90	27.06	47.90	91.2	82.39		338.11
5	MOROCCO	0.50	7.43	7.41	44.4	21.67		
-		0.50				21.07	50.52	57.00
6	ALGERIA	0.35	6.53	7.51	237.8	20.29	35.19	57.34
7	LIBYA	0.23	1.53	2.00	175.9	3.22	6.07	11.06
8	SENEGAL	0.19	5.03	9.72	19.6	5.97	10.04	18.93
9	GUINEA	0.18	1.32	7.51	24.5	5.29	7.93	13.91
10	TUNISIA	0.18	3.31	4.50	16.3	6.67	9.73	13.60
11	MATT	0.15	1 01	16 70	10/ 0		10.04	01 07
	MALI ZIMBABWE	0.15 0.15	1.91 2.55	16.79 15.91	124.0	6.94	12.36	
	TANZANIA	0.13	4.00	36.60	38.6 88.9	7.93 19.11	15.13	
	ETHIOPIA	0.14	13.14	24.94	120.8	32.92		111.98
	SIERRA LEONE	0.10	1.52	24.94	7.2	3.67	4.87	7.81
15		0.10	1.72	2.70	1.2	J•07	4.07	7.01
16	SOMALIA	0.08	1.02	1.74	63.6	5.12	7.08	13.20
17	MOZAMBIQUE	0.07	2.78	41.43	78.3	11.05	21.78	
18	GHANA	0.06	1.04	10.96	22.6	12.46	21.92	37.75
	IVORY COAST	0.06	2.73	14.09	31.5	8.57	15.58	28.13
20	SWAZILAND	0.06	0.07	0.86	1.7	0.59	1.04	1.94
21	CHAD	0.05	3.10	17.04	127.5	4.64	7 20	10 10
	KENYA	0.05	1.85	6.72	57.0	17.86	38.53	13.12 82.85
	ZAIRE	0.03	5.81	177.66	232.2	29.95		104.39
	BURKINA FASO			10.71	27.1	7.28	10.54	19.49
	GAMBIA	0.03	0.13	0.53	1.1	0.64	0.90	1.50
	BENIN	0.02	1.34	6.35	11.3	3.75	6.38	12.17
	CAMEROON	0.02	5.89	31.54	47.2	8.86	14.42	25.23
	LIBERIA	0.02	0.11	5.24	11.1	2.11	3.56	6.76
	MALAWI	0.02	2.29	4.12	8.8	6.57	11.67	23.19
30	MAURETANIA	0.02	0.18	1.40	103.1	1.73	3.00	5.90
31	NIGER	0.02	3.63	11.76	126.1	5.65	9.75	18.94
	ZAMBIA	0.02	5.13	51.08	74.3	6.16	11.24	23.80
	ANGOLA	0.01	2.94	77.31	123.9	7.45	13.23	24.47
	BOTSWANA	0.01	1.35	1.68	60.0	0.86	1.86	4.06
	BURUNDI	0.01	1.09	0.99	2.6	4.46	6.95	11.05

TABLE 1 (cont'd)

		CULTIVATED AREAS (million hectares)			COUNTRY AREA	POPULATION (million persons)		
	IF	RIGATED 1982	RAINFEI 1982	) RAINFED POTENTIAL	(M.ha)	1982	2000	2025
36	CONGO	0.01	0.65	21.65	34.2	1.62	2.65	5.05
37	MAURITIUS	0.01	0.09	0.10	0.2	0.99	1.30	1.61
38	RWANDA	0.01	0.74	0.90	2.5	5.11	10.57	22.16
39	TOGO	0.01	1.35	2.14	5.6	2.79	4.60	9.02
40	UGANDA	0.01	4.17	10.75	20.0	14.06	26.77	52.33
41	CAPE VERDE	0.002	0.04	0.04	0.4	0.34	0.38	0.46
42	CENTRAL AFRI	CA –	1.88	35.83	62.3	2.40	3.74	6.72
43	COMOROS	-	0.02	0.10	0.2	0.38	0.72	1.08
44	EQ.GUINEA	-	0.13	1.85	2.8	0.38	0.56	0.94
45	GABON	-	0.28	12.88	26.2	1.07	1.61	3.27
46	GUINEA BISSA	.u –	0.26	2.03	3.6	0.59	1.24	2.14
47	LESOTHO		0.23	0.34	3.0	1.41	2.25	4.05
48	SAO TOME	-	0.001	0.06	0.1	0.09	0.15	0.28
TOI	TALS	9.00	142.48	835.5	2769.0	465.8	826.5 1	550 6
101		2.00			2,07.0		020.J I.	0.20

NOTES: 1 Sources: For areas and populations FAO Production Yearbook 1982. For irrigated areas FAO Land, Population

and Food Study

- 2 There are very wide discrepancies between the irrigated areas quoted in different texts. Much of this seems to depend on whether only institutional irrigation (governments and large companies) is counted, or whether informal (village and family) systems are also included. The figures used try to include both these groups.
- 3 Sometimes there are also differences between area equipped for irrigation, and area actually in use. Generally we believe the above figures are equipped areas.
- 4 In a few countries actual rainfed land (1982) exceeds potential rainfed land (Burundi, Morocco). This means that population pressure is causing some utilisation of land that is not suitable for sustainable farming in the long-term.
- 5 Countries are arranged in order of their irrigated areas in 1982.

6 Djibouti and Seychelles not included.

# Food-production potential of African countries, without irrigation.

## POTENTIAL POPULATION-SUPPORTING CAPACITY (million persons)

Ag	ricultural input	LOW	MEDIUM
1	EGYPT	0.6	3.12
2	SUDAN	50.56	229.86
3	MADAGASCAR	43.02	186.82
4	NIGERIA	50.74	214.84
5	MOROCCO	12.48	26.78
6	ALGERIA	4.90	22.50
7	LIBYA	0.49	2.39
8	SENEGAL	3.54	18.54
9	GUINEA	14.28	53.28
10	TUNISIA	1.05	4.85
11	MALI	7.11	34.41
	ZIMBABWE	9.02	47.42
13	TANZANIA	34.64	143.74
	ETHIOPIA	16.15	67.65
15	SIERRA LEONE	4.70	27.40
16	SOMALIA	0.78	1.87
17	MOZAMBIQUE	37.92	156.42
18	GHANA	20.06	88.26
19	IVORY COAST	47.76	164.46
20	SWAZILAND	0.56	3.36
21	CHAD	13.40	69.60
22	KENYA	2.90	11.30
23	ZAIRE	291.74	1280.84
24	BURKINA FASO	5.38	26.38
25	GAMBIA	0.64	3.24
26	BENIN	6.22	27.60
27	CAMEROON	76.72	209.12
28	LIBERIA	9.42	47.72
29	MALAWI	6.62	24.22
30	MAURETANIA	0.46	1.96
31	NIGER	0.74	2.54
32	ZAMBIA	48.82	215.82
33	ANGOLA	53.16	278.80
34	BOTSWANA	0.86	4.76
35	BURUNDI	0.86	4.56

### TABLE 2 (cont'd)

Agr	icultural input	LOW	MEDIUM
36	CONGO	40.36	162.36
37		0.33	0.93
38	RWANDA	0.66	3.56
39	TOGO	3.86	18.36
40	UGANDA	10.96	43.96
41	CAPE VERDE	N/A	N/A
42	CENTRAL AFRICA	44.80	211.80
43	COMOROS	0.10	0.50
44	EQ.GUINEA	3.90	11.50
45	GABON	41.80	126.80
46	GUINEA BISSAU	2.30	9.00
47	LESOTHO	0.60	1.40
48	SAOTOME	0.20	0.60
	TOTALS	1028.0	42979.8

#### NOTES;

- 1 Countries are arranged as in Table 1, i.e.in order of their irrigated areas, 1982
- 2 Sources: FAO Land Population and Food Study C L Abernethy, A H Bunting and A H Kassam: Development of irrigated agriculture in Africa: Needs and justification(1985).
- 3 Population supporting capacity is calculated for rainfed conditions only:no irrigation.
- 4 Low agricultural inputs means (approximately) traditional practices. Medium inputs means intermediate between this and modern commercial farming.
- 5 Yields depend upon environment and suitable crop. In cereal equivalent they are about 250-420 kg/ha for low inputs, 1050-1700 kg/ha for medium inputs.
- 6 Population-supporting capacity is calculated from an assumed dietary intake of 2,400 kcal/person/day in Mediterranean countries, 2,325 kcal/person/d elsewhere. Cereal equivalents are about 295 kg/person/y, 286 kg/person/y.

Anticipated deficits/excesses in population-support capacity of African countries, without irrigation.

DEFICIT(-) OR EXCESS(+) DEFICIT(-) OR EXCESS (+) IN POPULATION-SUPPORT CAPACITY IN POPULE TION-SUPPORT CAPAC Units million persons % of actual population							
Ye	ar	2000	2025	2000	2025		
Ag	ri.inputs	LOW	MEDIUM	LOW	MEDIUM		
1	EGYPT	-64.52		-99.0	-96.8		
2	RWANDA	- 9.91		-93.8			
3	KENYA	-35.63		-92.5			
4	NIGER	- 9.01	= <b>- - - -</b>	-92.4			
5	LIBYA	- 5.58	- 8.67	-91.9			
6 7	TUNISIA	- 8.68		-89.2	-64.3		
	SOMALIA	- 6.30		-89.0	-85.8		
8	BURUNDI	- 6.09		-87.6			
9	COMOROS	- 0.62	- 0.58	-86.1	-53.7		
10	ALGERIA	-30.29	-34.84	-86.1	-60.8		
11	MAURETANIA	- 2.54	- 3.94	-84.7			
12	MAURITIUS	- 0.97		-74.6			
13	LESOTHO	- 1.65		-73.3			
14	ETHIOPIA	-42.26					
15	NIGERIA	-111.19	-123.27	-72.4 -68.7	-39.6 -36.5		
16	MOROCCO	-23.84	-33.08				
17	SENEGAL	- 6.50		-65.6			
18	UGANDA	-15.81	- 8.37	-65.7			
19	BOTSWANA	- 1.00	+ 0.70	-59.1			
20	BURKINA FASO	- 5.16	+ 6.89	-53.8	+14.7		
21				-49.0	+35.4		
21 22	SWAZILAND	- 0.48		-46.1	+73.2		
22	MALAWI	- 5.05		-43.3	+ 4.4		
24	MALI	- 5.25	+13.04	-42.5	+61.0		
24	ZIMBABWE	- 6.11	+14.76	-40.4	+45.2		
25	GAMBIA	- 0.26	+ 1.74	-28.9	+116.0		
26	TOGO	- 0.74	+ 9.34	-16.1	+103.5		
27	TANZANIA	- 4.49	+59.93	-11.5	+ 71.5		
28	GHANA	- 1.86	+50.51	- 8.5	+133.8		
29	SIERRA LEONE	- 0.17	+19.59	- 3.5			
30	BENIN	- 0.16	+15.43	- 3.5 - 2.5	+250.8		
21				- 2.5	+126.8		
31	SAO TOME	- 0.05	+ 0.32	+33.3	+114.3		
32	SUDAN	+17.63	+174.48	+53.5	+315		
33	GUINEA	+ 6.35	+39.37	+80.1	+283		
34 25	MOZAMBIQUE	+16.14	+116.72	+74.1	+294		
35	CHAD	+ 6.10	+56.48	+83.6	+430		

.50

			EXCESS(+) RT CAPACITY	•	-) OR EXCESS (+) TION-SUPPORT CAPACITY
Units		million	persons		ual population
Year		2000	2025	2000	2025
Agric.	Inpucs	LOW	MEDIUM	LOW	MEDIUM
36	GUINEA BISSAU	+ 1.06	+ 6.86	+85.5	+321
37	LIBERIA	+ 5.86	+40.96	+164.6	+606
38	MADAGASCAR	+27.47	+157.16	+176.7	+530
39	IVORY COAST	+32.18	+136.33	,+206.5	+485
40	ANGOLA	+39.93	+254.33	+302	+1039
41	ZAMBIA	+37.58	+192.02	+334	+807
42	CAMEROON	+62.30	+183.91	+432	+729
43	ZAIRE	+239.33	+1176.45	+457	+1127
44	EQUATORIAL GUIN	IEA +3.34	+10.56	+596	+1123
45	CENTRAL AFRICA	+ 41.06	+205.08	+1098	+3052
46	CONGO	+37.71	+157.31	+1423	+3115
47	GABON	+40.19	+123.53	+2496	+3778
	ALL AFRICA	+201.7	+2737.6	+24.4	+175.5

- NOTES; 1 Countries are arranged in order of the column 3 figures: i.e. the percentage of their population that cannot be fed in the year 2000 be low-input rainfed farming.
  - 2 Data are derived from Tables 1 and 2. Column 1 of this Table is obtained by subtracting column 6 of Table 1 from column 1 of Table 2.
  - 3 Thus line 22 (for example) means that in the year 2000, under traditional agricultural inputs and rainfed farming only, Malawi would have a food deficit equivalent to 5.05 M persons, or 43.3% of its expected population at that date ; but by 2025, assuming it has upgraded agricultural inputs to the medium level, it could have a food surplus equivalent to 1.03 M persons, or 4.4% of its predicted population.
  - 4 This Table (and Table 2) make the assumptions that all suitable land is brought into use, and that it is all used for food production (i.e.non -food crops like cotton are ignored) and that there is no irrigation. The purpose is to discover who has most need of irrigation for food production.
  - 5 Dijibouti, Seychelles and Cape Verde not included.

## Proposed locations of IIMI centres in Africa.

Centre	Base country	Other countries in regional group	Irrigated hectares in group
ANTANANARIVO	Madagascar		960,000
WAD MEDANI	Sudan		1,700,000
CAIRO	Egypt		2,470,000
RABAT	Мотоссо	Algeria Tunisia Libya	1,260,000
ST.LOUIS	Senegal	Mauretania Gambia Guinea Sierra Leone Liberia	540,000
OUAGADOUGOU	Burkina Faso	Mali Niger Ivory Coast Ghana Togo Benin	350,000
KANO	Nigeria	Chad Cameroon	910,000
NAIROBI	Kenya	Ethiopia Somalia Uganda Rwanda Burundi	250,000
HARARE	Zimbabwe	Tanzania Mozambique Malawi Zambia Angola Botswana Lesotho Swaziland	480,000

Q

# Suggested topics of study at the nine proposed centers of operation

TOPICS:		and	Ц	logies				ed/rainfed	Ing
	Self management of irrigation systems	Labour constraints farmer behaviour	Very small irrigation	Water saving technologies	Equity	Planning	Settlement	Conjunctive irrigated/rainfed systems	Financing of operating costs
PROGRAM AREAS ARE:	С	A/B	С	A	A	A	D	D	A
Antananarivo	x		x						x
Wed Medani		x							x
Cairo				x	x				
Rabat				x	x				x
St Louis		x	x			x	х	x	
Ouagadougou	x		х			x	x	x	
Kano			x				x		
Nairobi						x	x		
Harar						x	x	x	x

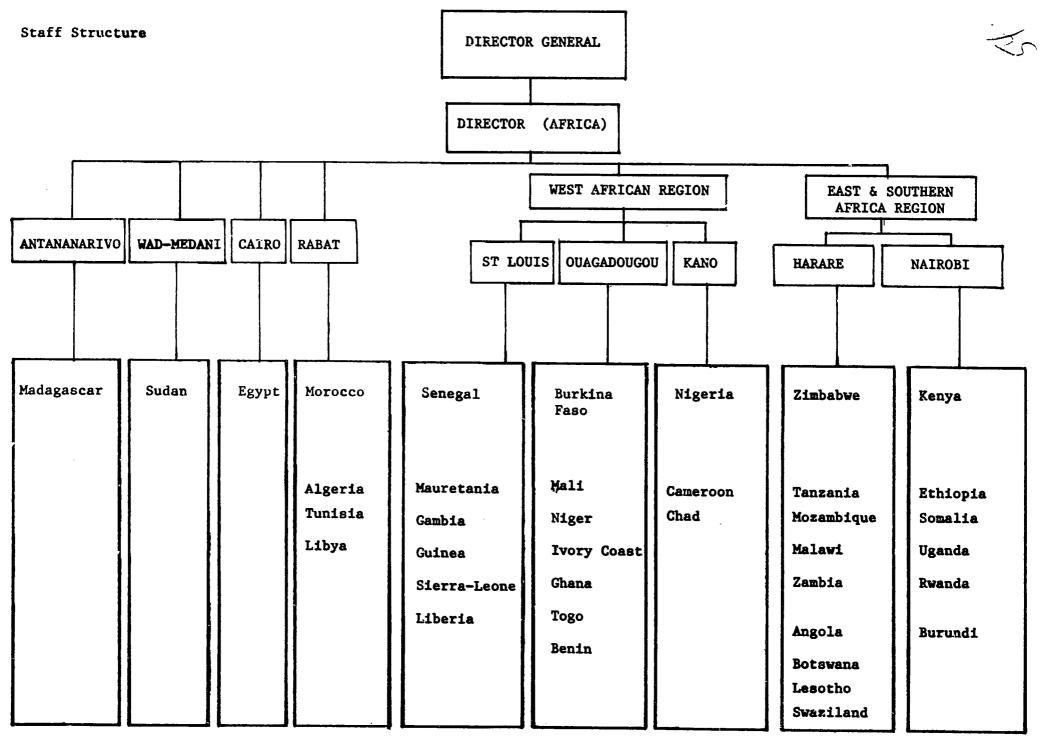
NOTES:

IIMI program areas (see section 1.1) are:

- A System management
- B Rehabilitation and improvement
- C Farmer-managed systems
- D Other

1 63





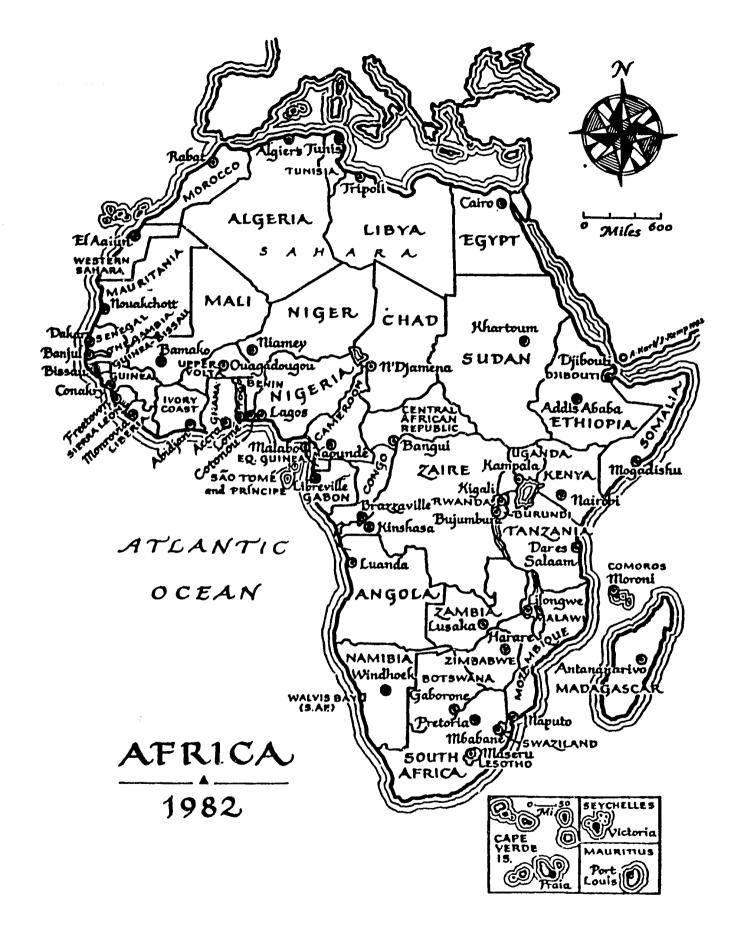
STAGE	I	II	1.11	IV	v	VI	VII	VIII
Antananarivo	Е			A/P	R		S	<b></b>
Wad Medani	E		Р	A	R	S		
Cairo		E			A/P	R	S	
Rabat	E/A		P	A	R	S		
St Louis	E				A/P	R	S	
Ouagadouou	E		Р	A	R	S		
Kano		E			A/P	R	S	
Nairobi		Е				A/P	R	S
Harare	Е					A/P	R	S
REGION								
West Africa								ο
East and Southern Africa								0

Symbols:	E	Explora.ory discussions
	A	Administrative negotiations
	Р	Project definition
	R	Recruitment of resident scientists
	S	Resident scientists in post and field research program start
	0	Establishment of regional offices

Note: The program is indicated in several stages and their length cannot be predicted at this time.Stage I is up to the end of 1985.

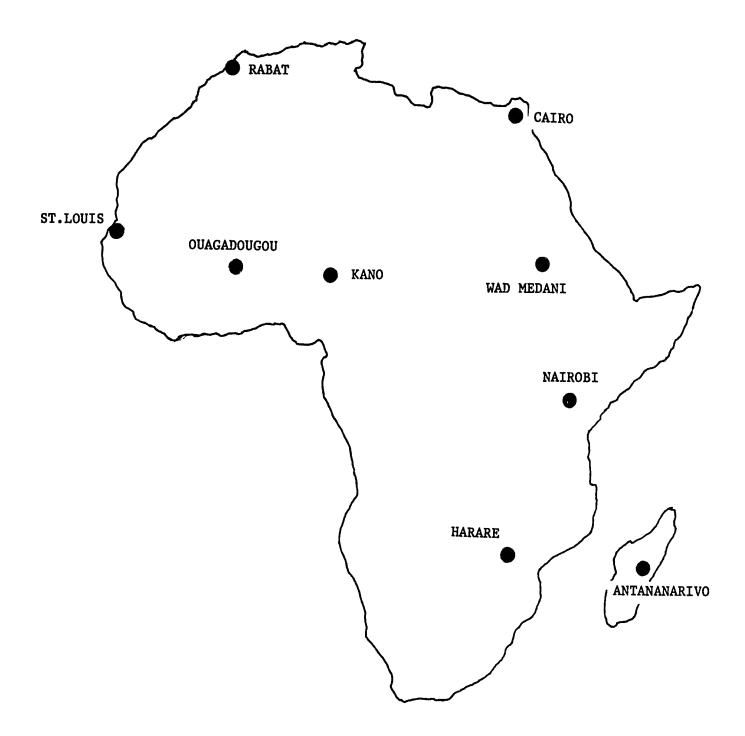
## TABLE 7 Phasing of the early stages of the program

5



Map 1. The countries of Africa.

- 56'



Map2. Proposed centers and regional groupings for IIMI operations.

## ILLUSTRATIVE COST ESTIMATES FOR TWO MODELS OF IIMI ACTIVITY IN AFRICA

The Institute has not prepared budgets for the Africa initiatives discussed in the report. The proposed budget for the Pakistan unit of IIMI, with adjustments, may be illustrative of the costs anticipated for a subregional center in Africa. Similarly, costs identified for a resident scientist unit in Morocco are illustrative of that model.

#### 1. Subregional Center (Branch) Model

The Pakistan "branch" model is based on seven internationally-recruited staff at full development and an annual operating budget of US\$1.75 million in 1985 dollars. The table below summarizes that budget and the adjustments from it to illustrate the costs of a subregional center in Africa based on five internationally-recruited staff members with substantial travel to countries within the subregion.

	Pakistan	<u>Africa</u>
	(US thousand	dollars per year)
Staff	800	600
Travel and research	350	450
Training	250	350
Supplies and equipment	250	300
Unallocated	100	100
Total	1,750	1,800
Total, incl 43 % to core		2,600

#### 2. Resident Scientist Model

Annual costs estimated for a project in <u>Morocco</u>, also in thousand 1985 dollars, assuming one resident scientist whose responsibilities are largely limited to Morocco:

Staff	120
Travel	10
Research and supplies	60
Training	20
Equipment	30
Total	240
Total, incl 43 % to core	340

## PARTIAL LIST OF RELEVANT INSTITUTIONS AND AGENCIES

The two IIMI Exploratory Missions to eight African countries met with representatives of many institutions and agencies with an interest in irrigation management. The following list outlines the more relevant national ministries, departments and agencies, as well as regional and international organizations. The list is not meant to be comprehensive. Beneath it are the full names of some of the acronyms.

Senegal:         Adviser to President       ISRA       SAED       OMVS       IBRD EEC         Sci.6 Tech. Research       SOMIVAC       OMVG       CCCE FAO         Rural Dev.       Comite Int. "Apres - Barrage"       WARDA       Ford F. USAID Dutch Canada         Mali:       Agriculture       Genie Rural Office du Niger.       OMVS       IBRD EEC         Mali:       Agriculture       Genie Rural Office du Niger.       OMVS       IBRD EEC         Mali:       Agriculture       Genie Rural Office du Niger.       OMVS       IBRD EEC         Matiture       Genie Rural Office du Niger.       OMVS       IBRD EEC         Burkina Faso:       Operation Riz Mopti.       FAO UNDP         Burkina Faso:       VRAZ       AVV       CIEH       IBRD EIER         Higher Ed.& Sci.Res.       FEER       FAO UNDP       UNDP		<u>Ministries</u>	Departments	Agencies	Regional	International
President     SOMIVAC     OMVG     EEC       Sci.& Tech.     SOMIVAC     OMVG     CCCE       Research     Comite Int.     UNDP       Rural Dev.     "Apres -     WARDA     Ford F.       Barrage"     USAID     Dutch       Canada     Canada       Mali:     Agriculture     Genie Rural Office du Niger.     OMVS     IBRD       Institut     CCCE     CCCE     EEC       Institut     CCCE     CCCE       economie     Operation     FAO       rurale.     Riz Mopti.     UNDP       Burkina Faso:     Agriculture     IVRAZ     AVV     CIEH     IBRD       Higher Ed.&     FEER     FEER     FAO       Higher Ed.&     FEER     FAO     UNDP	<u>Senegal</u>					
SolitvacOMVGCCCE FAOResearchComite Int. "Apres - Barrage"UNDPRural Dev.Barrage"WARDAFord F. USAID Dutch CanadaMali:Mali:IBRD CCCE EEC Institut economie rurale.OMVSIBRD EEC CCCE VARDABurkina Faso:AgricultureIVRAZ WaterAVV ONBI EIER EIER CILSS CCCE FAO UNDPCIEH ERC EEC CLSS CCCE FAO UNDP			ISRA	SAED	OMVS	
Research Rural Dev.Comite Int. "Apres - Barrage"UNDP Ford F. USAID Dutch CanadaMali:		Sci.& Tech.		SOMIVAC	OMVG	CCCE
Rural Dev.     Barrage"     USAID Dutch Canada       Mali:		Research				UNDP
Mali:       Agriculture       Genie Rural Office du Niger.       OMVS       IBRD EEC CCCE         Institut       Operation       FAO         economie       Operation       FAO         rurale.       Riz Mopti.       UNDP         Burkina Faso:       IVRAZ       AVV       CIEH       IBRD         Higher Ed.&       FEER       FAO       CILSS       CCCE         Higher Ed.&       FEER       FAO       UNDP		Rural Dev.		•		USAID Dutch
AgricultureGenie RuralOffice du Niger.OMVSIBRD EEC CCCEInstitut economieOperation rurale.FAO UNDP USAIDBurkina Faso:AgricultureIVRAZAVV ONBICIEH EIER 		** ** ** ** ** ** ** ** ** **	ينه هي ها ها هه جو اين اين هو خو اين هو خو ا	نه هي ون من بنت ان جز جه به ان ان هر هه ان ان ا	یو هو چه چه چه مو مو منه مه ده ا	Canada
Niger.EECInstitutCCCEeconomieOperationrurale.Riz Mopti.UNDPUSAIDBurkina Faso:VVAgricultureIVRAZAvvCIEHUSAIDBurkina Faso:AgricultureIVRAZAgricultureIVRAZAgricultureIVRAZAgricultureIVRAZAgricultureIVRAZAgricultureIVRAZAgricultureIVRAZAgricultureIVRAZMaterONBIEIEREECCILSSCCCEHigher Ed.&FERFAOUNDP	<u>Mali</u> :					
Institut cCCCE economie Operation FAO rurale. Riz Mopti. UNDP USAID Burkina Faso: Agriculture IVRAZ AVV CIEH IBRD Water ONBI EIER EEC CILSS CCCE Higher Ed.& FEER FAO Sci.Res. VDDP		Agriculture	Genie Rural		OMVS	
rurale. Riz Mopti. UNDP USAID Burkina Faso: Agriculture IVRAZ AVV CIEH IBRD Water ONBI EIER EEC CILSS CCCE Higher Ed.& FEER FAO Sci.Res. UNDP				-		CCCE
Burkina Faso:         Agriculture IVRAZ       AVV       CIEH       IBRD         Water       ONBI       EIER       EEC         Higher Ed.&       FEER       FAO         Sci.Res.       UNDP						
Agriculture IVRAZ AVV CIEH IBRD Water ONBI EIER EEC CILSS CCCE Higher Ed.& FEER FAO Sci.Res. UNDP		ندی ها چه ها به خا چه کا کا کا				USAID
WaterONBIEIEREECCILSSCCCEHigher Ed.&FEERFAOSci.Res.UNDP	Burkina	Faso:				
Higher Ed.&FEERFAOSci.Res.UNDP		-	IVRAZ		EIER	EEC
				FEER	01200	FAO UNDP

Annex 2

	Ministries	Departments	Agencies	<u>Regional</u>	<u>International</u>	
<u>Niger</u> :	Rural	Genie Rural	ONAHA	AGRHYMET		
	Development				EEC CCCE FAO UNDP USAID	
Madagas	car:					
	MPRA	DIR O.M.H.L. Ope. P.P.I. AGRO FOFIFA	SOMALAC SAMANGOKY SODEMO FIFABE		IBRD EEC CCCE USAID	
	Univ.Antana. (UER geog.)					
Zambia:						
	MAWD	NIRS Makulu R.C.	Z.Sugar C.		IBRD EEC	
	Univ.Zamb.					
Zimbabwe	2:					
	MLA&LD	AGRITEX Ag.Research		SADCC	IBRD USAID	
	University (Fac. agr.)	Center	Farm.Union		Southern Afr.reg.prog	
Sudan:						
	Ministry of Irrig.	Hydr.Res. Station	Gezira Board; Babad	AOAD	Ford	
	A.R.C. University of Gezira	Irrigation Services	Rahad			

2

### List of institutions and acronyms from previous table:

#### Senega1

OMVS ISRA SAED	Organisation Pour La Mise En Valeur Du Fleuve Senegal. Institut Senegalais De Recherches Agricoles. Societe Nationale D'amenagement Et D'exploitation Des Terres Du Delta Du Fleuve Senegal, Des Vallees Du Fleuve Senegal Et De La
	Faleme.
CNAPTI	Centre National D'application Et De Perfectionnement Des Techniques D'irrigation.
INDR	Institut National Du Developpement Rural.
INRA	Institut Senegalais De Recherche Agronomique. Centre De Saint Louis.

#### Mali

Office Du Niger - Irrigation Scheme.

GR	Genie Rural
IER	Institut D'economie Rurale.

#### Burkina Faso

Ministere De L'eau Ministere De L'agriculture - Projet De Sensibilisation Et De Formation Des Paysans Autour Des Barrages. Petit Bagre - Pilot Irrigation Scheme. Tenkodogo.

ONBAHOffice National Des Barrages Et Des Amenagements Hydro-agricolesAVVAutorite Pour L'amenagement Des Vallees Des Voltas.CIEHComite Interetats D'etudes Hydrauliques.EIEREcole Interetats Des Ingenieurs De L'equipement Rural.FEERFonds D'eau Et D'equipement Rural

#### Niger

AGRYMET	Centre Agro-Hydro-Meteorologique
TOULA	Irrigation Scheme (Tillabery)

#### Madagascar

MPARA	Ministere de la Production Agricole et de la Reforme Agraire
DIR	Direction de l'Infrastructure Rurale
OMHL	Direction de la Microhydraulique
FOFIFA	National Center for Applied Research on Rural Development
AGRO	Etablissement d'Enseignement Supérieur des Sciences Agron.
MAMOKATRA	Entreprise de Développement Rural (public consultant firm)
PPI	Operation "Petit Perimetre Irrigue" (Small Irrigation System)

#### Zambia

Ministry of Agriculture and Water Development University of Zambia Mount Makulu Research Station

RDSB	Rural Development Studies Bureau
NIRS	National Irrigation Research Station (Mazabuka)
ZSC	Zambia Sugar Company Ltd.

#### Zimbabwe

Ministry of Lands, Agriculture and Rural Development Ministry of Energy, Water Resources and Development University of Zimbabwe Commercial Farmers Union

Agricultural Technical & Extension Services
Agricultural Research Center
Agricultural Rural Development Authority
Commonwealth Development Corporation
Agricultural Finance Corporation
Faculty of Agriculture
Center for Applied Social Sciences

#### Sudan

Ministry of Irrigation Sudan Gezira Board University of Gezira Faculty of Agriculture Sciences Faculty of Economics & Rural Development University of Khartoum, Department of Geography

HRS Hydraulic Research Station IS Irrigation Services ARCAgricultural Research CorporationAOADArab Organization for Agricultural DevelopmentRahadIrrigation ProjectGeziraIrrigation SchemeN.KASSABPumping SchemeES SUKIPumping Scheme

.61